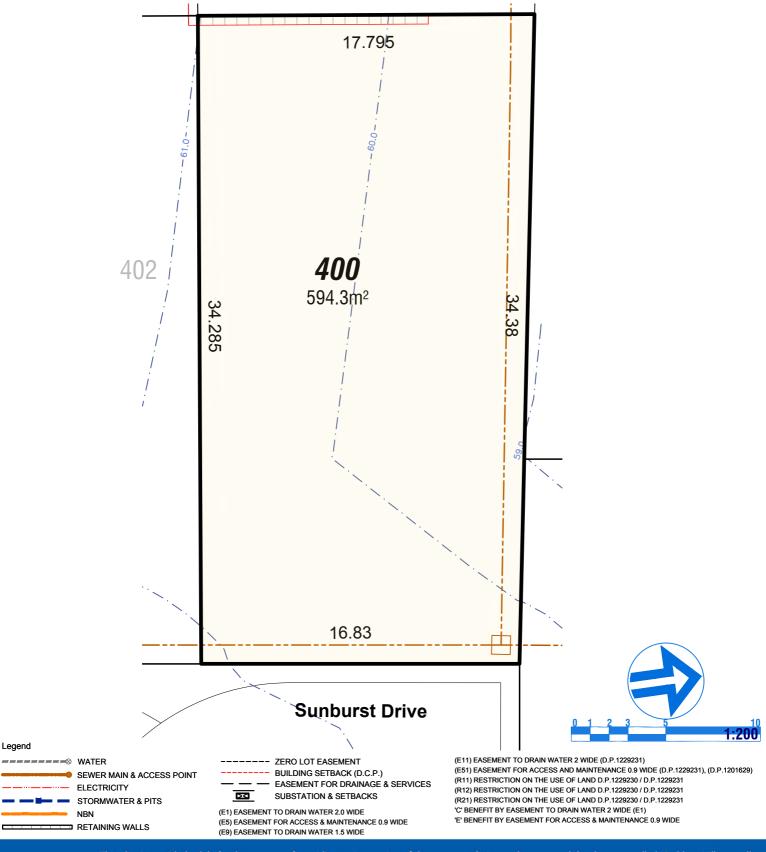


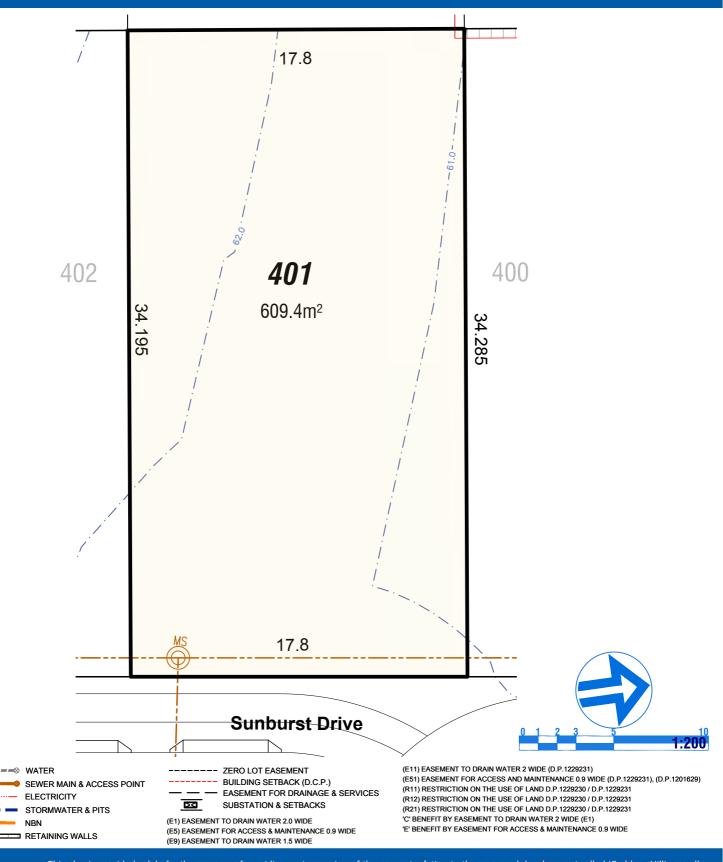
\*\*\*\*







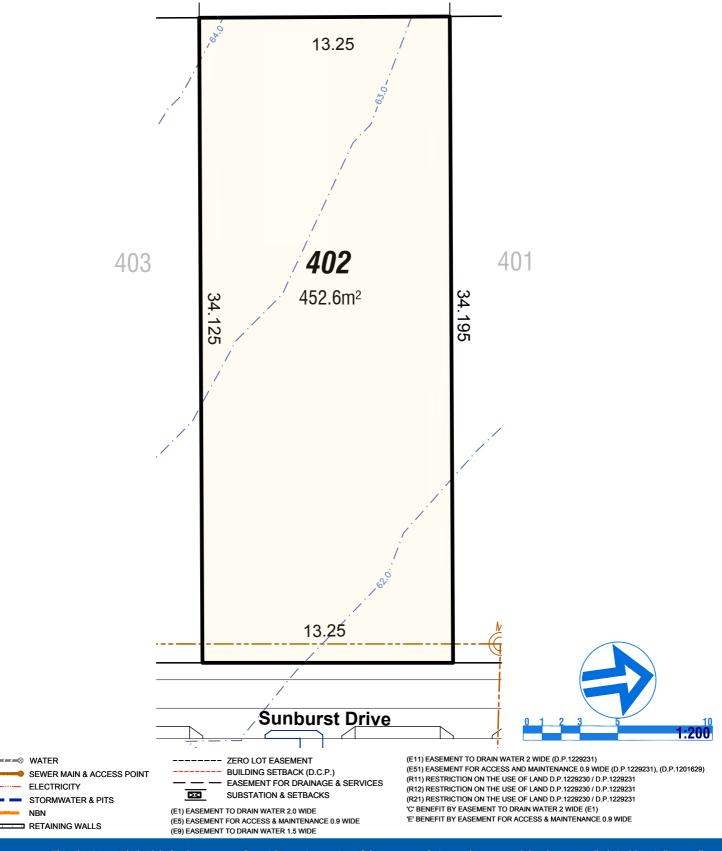
.... ....





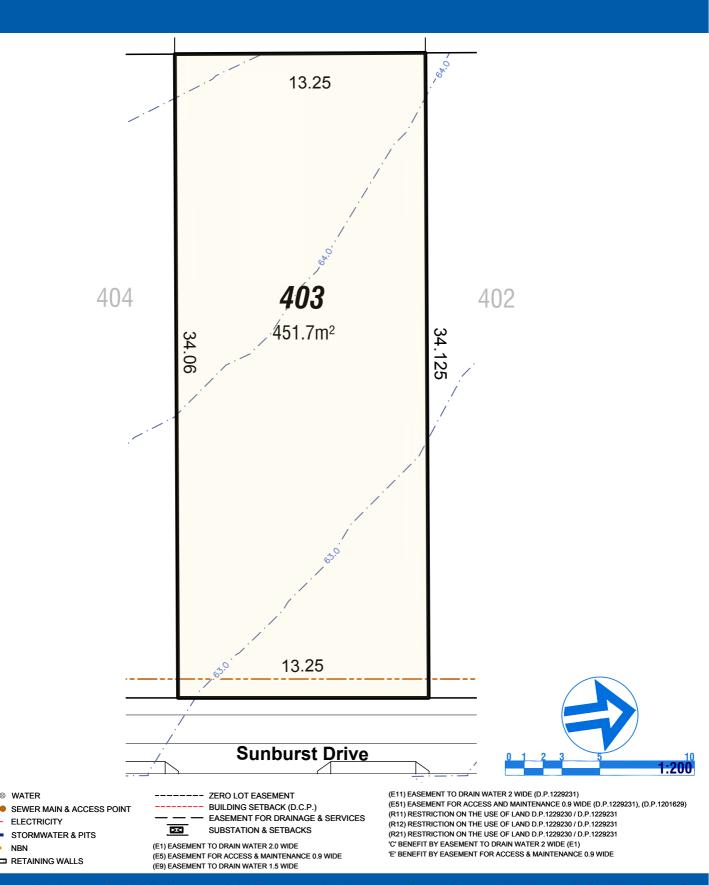
Legend







Legend





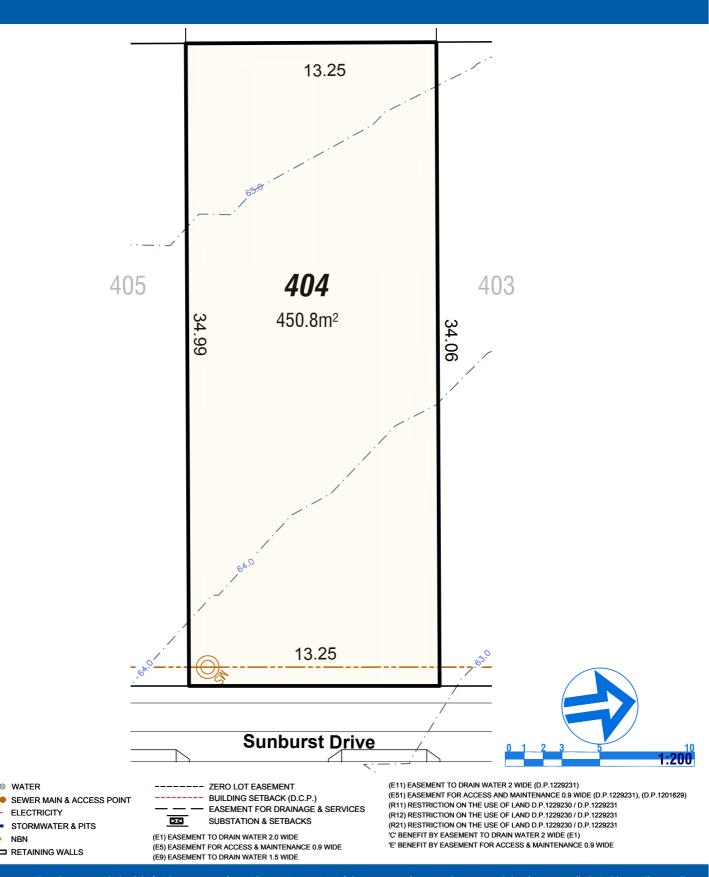
■ WATER

NBN

Legend

Caddens Hill







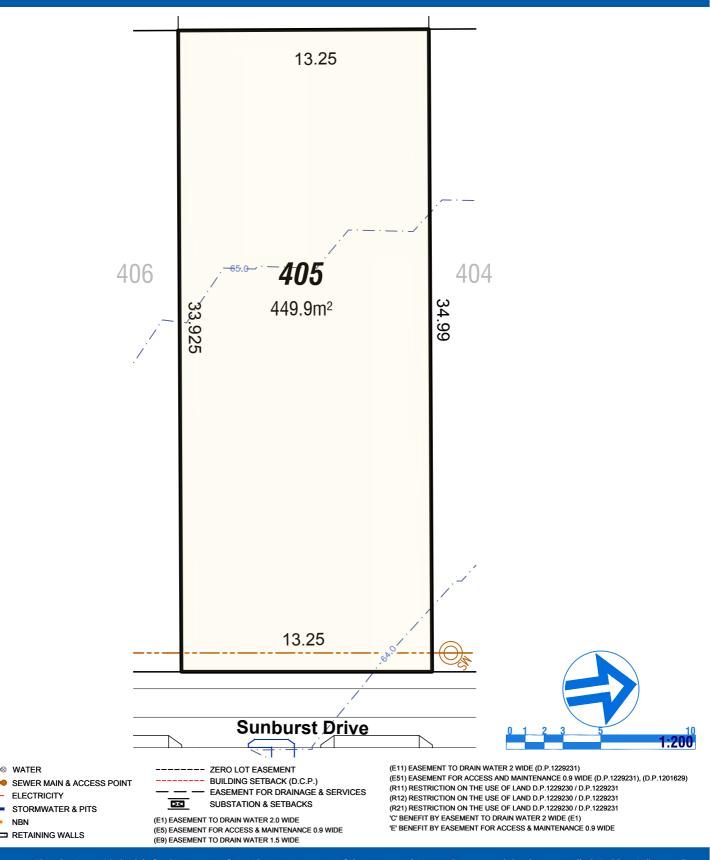
■ WATER

NBN

ELECTRICITY

Legend





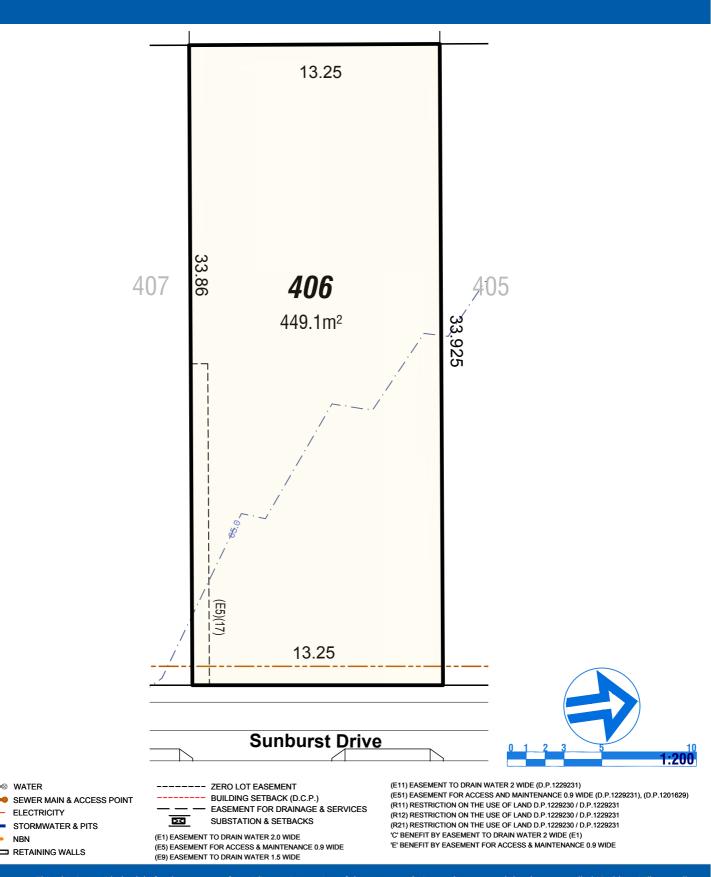


===⊗ WATER

NBN

Legend







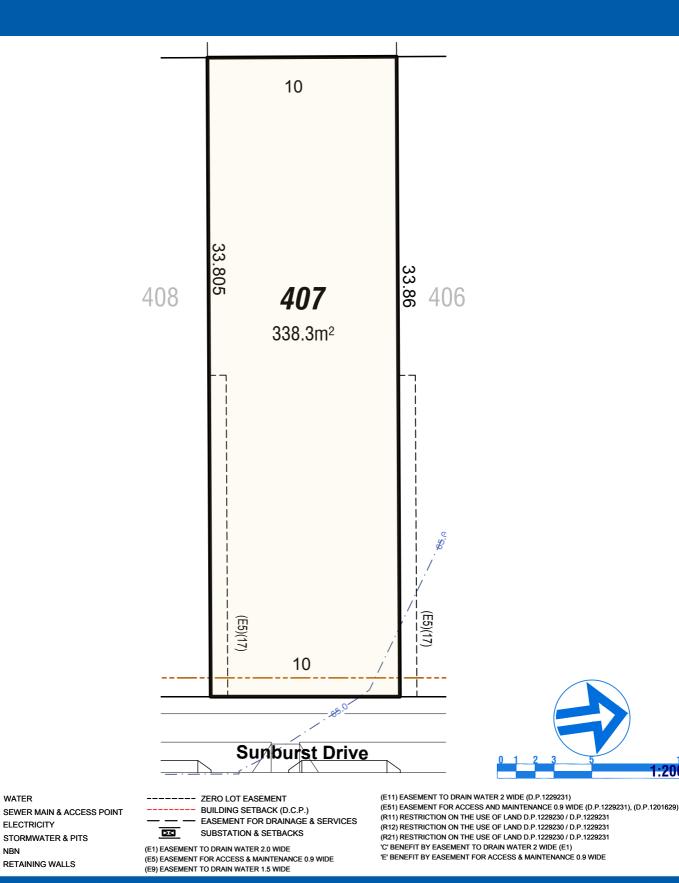
===⊗ WATER

NBN

ELECTRICITY

Legend







===⊗ WATER

NBN

ELECTRICITY

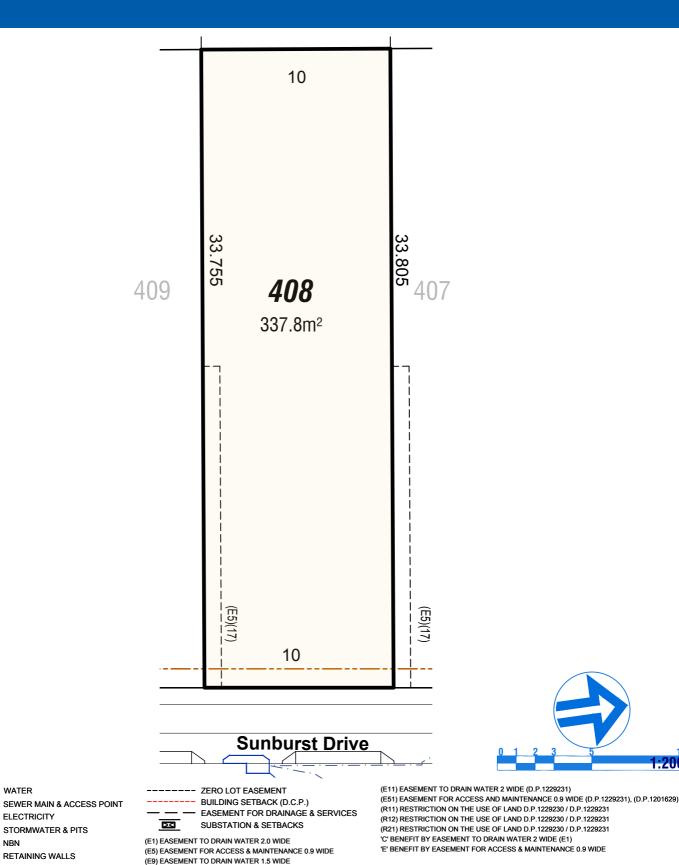
 ☐ RETAINING WALLS

STORMWATER & PITS

Legend

Caddens Hill

caddenshill.com.au/1800 833 822





===⊗ WATER

NBN

ELECTRICITY

 ☐ RETAINING WALLS

STORMWATER & PITS

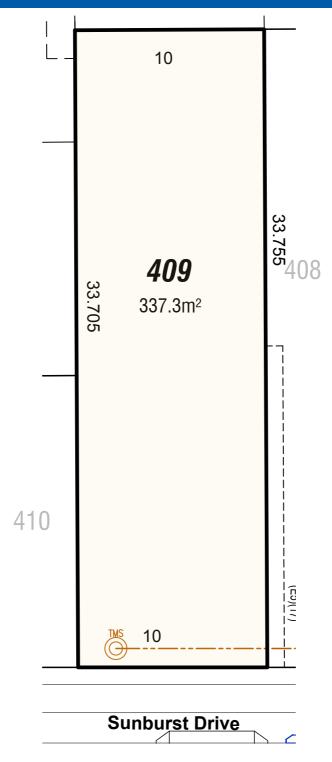
Legend

Caddens Hill

caddenshill.com.au/1800 833 822



.....







SEWER MAIN & ACCESS POINT
ELECTRICITY
STORMWATER & PITS
NBN
RETAINING WALLS

----- ZERO LOT EASEMENT
----- BUILDING SETBACK (D.C.P.)

EASEMENT FOR DRAINAGE & SERVICES
SUBSTATION & SETBACKS

(E1) EASEMENT TO DRAIN WATER 2.0 WIDE (E5) EASEMENT FOR ACCESS & MAINTENANCE 0.9 WIDE (E9) EASEMENT TO DRAIN WATER 1.5 WIDE (E11) EASEMENT TO DRAIN WATER 2 WIDE (D.P.1229231)

(E51) EASEMENT FOR ACCESS AND MAINTENANCE 0.9 WIDE (D.P.1229231), (D.P.1201629)

(R11) RESTRICTION ON THE USE OF LAND D.P.1229230 / D.P.1229231

(R12) RESTRICTION ON THE USE OF LAND D.P.1229230 / D.P.1229231 (R21) RESTRICTION ON THE USE OF LAND D.P.1229230 / D.P.1229231

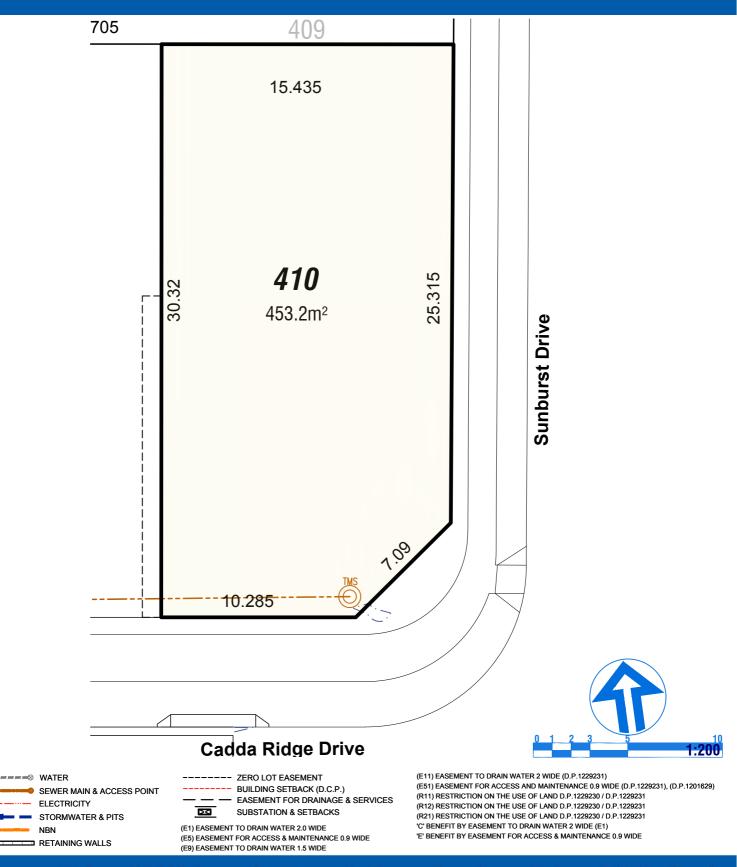
(R21) RESTRICTION ON THE USE OF LAND D.P.1229230 / D.P.122923
'C' BENEFIT BY EASEMENT TO DRAIN WATER 2 WIDE (E1)

'E' BENEFIT BY EASEMENT FOR ACCESS & MAINTENANCE 0.9 WIDE





.... ....

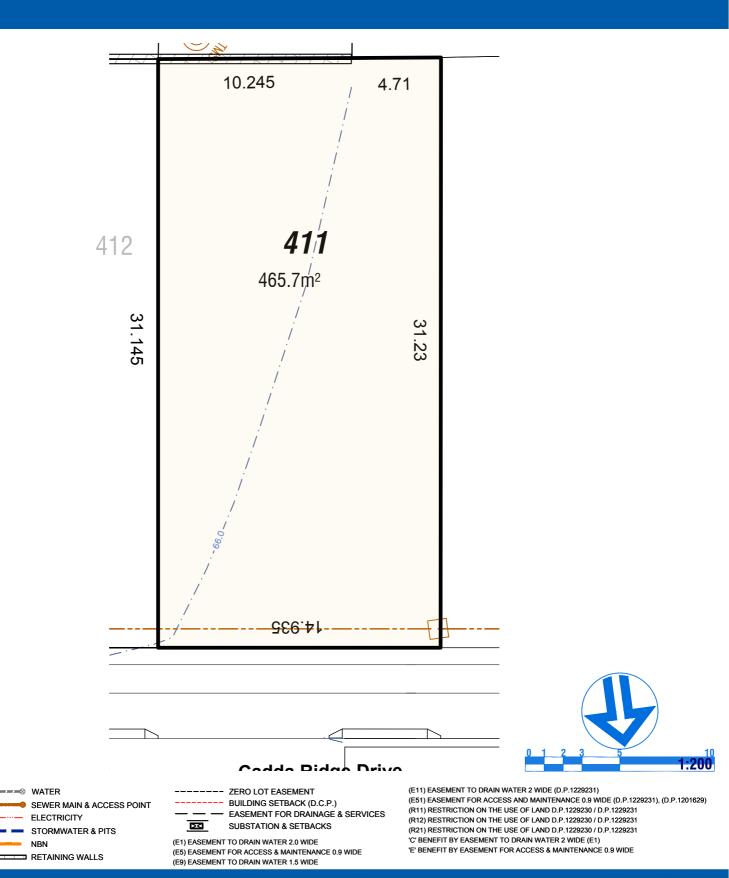




Legend



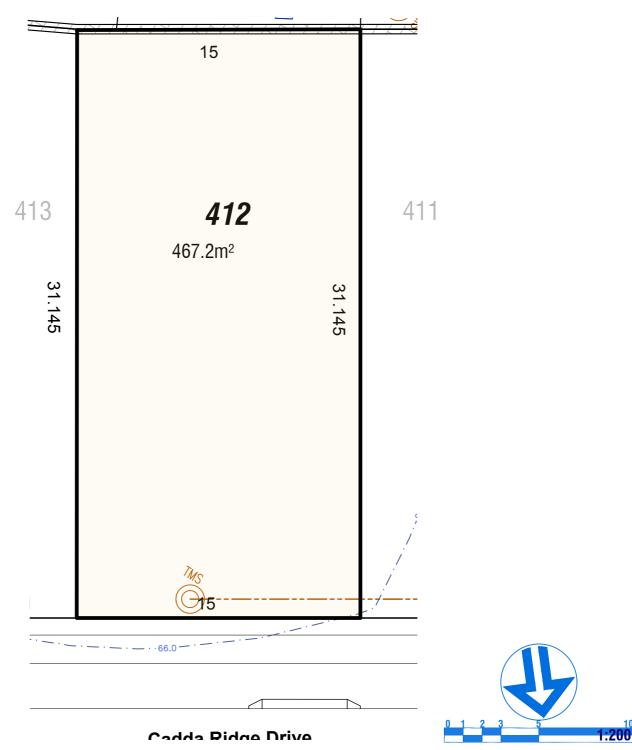
.....





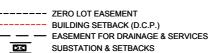
Legend











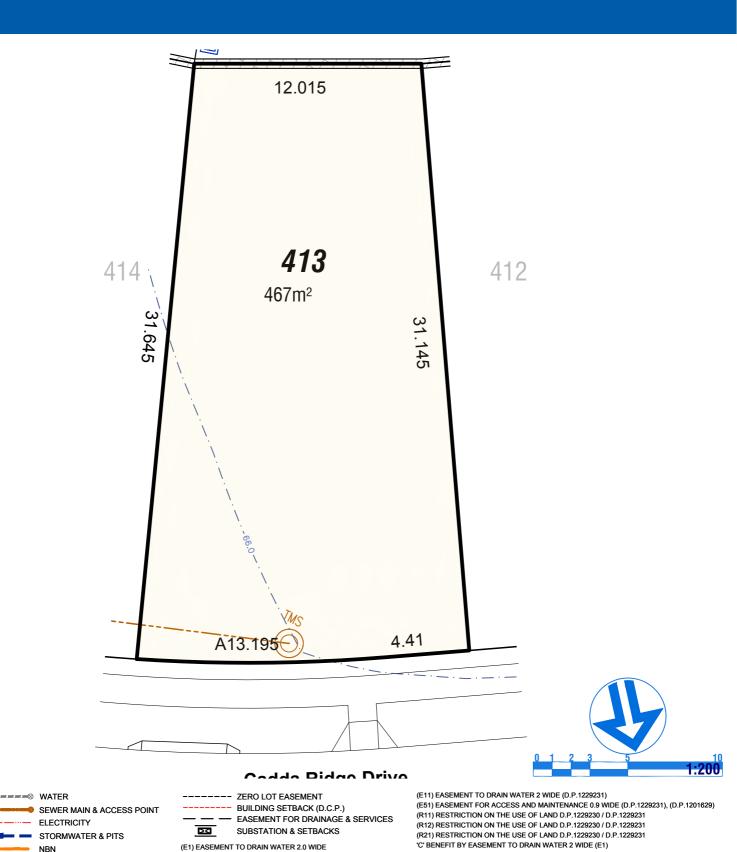
(E1) EASEMENT TO DRAIN WATER 2.0 WIDE (E5) EASEMENT FOR ACCESS & MAINTENANCE 0.9 WIDE (E9) EASEMENT TO DRAIN WATER 1.5 WIDE

(E11) EASEMENT TO DRAIN WATER 2 WIDE (D.P.1229231) (E51) EASEMENT FOR ACCESS AND MAINTENANCE 0.9 WIDE (D.P.1229231), (D.P.1201629) (R11) RESTRICTION ON THE USE OF LAND D.P.1229230 / D.P.1229231 (R12) RESTRICTION ON THE USE OF LAND D.P.1229230 / D.P.1229231 (R21) RESTRICTION ON THE USE OF LAND D.P.1229230 / D.P.1229231

'C' BENEFIT BY EASEMENT TO DRAIN WATER 2 WIDE (E1) 'E' BENEFIT BY EASEMENT FOR ACCESS & MAINTENANCE 0.9 WIDE









 ☐ RETAINING WALLS

Legend

This plan is provided solely for the purpose of providing an impression of the concept relating to the proposed development called 'Caddens Hill', as well as the approximate location of existing and proposed third party facilities, services or destinations, and is not intended to be used for any other purpose. Legacy Group does not make any representation or give any warranty in relation to the future development of the site, the staging of any future development or the current or future location or existence of any facilities, services or destinations. The plan is based on the present intention of, and information available to, Legacy Group and the current known requirements of relevant authorities at the time of creation of the plan and details may change due to future circumstances. Any indications of distance or size are approximate and for indicative purposes only, and are not to scale. The plan and any matters shown on or inferred from it do not give rise to a legally binding obligation on or representation or warranty by Legacy Group. Legacy Group accepts no liability for any loss or damage arising as a result of any reliance on this plan or its contents.


(E5) EASEMENT FOR ACCESS & MAINTENANCE 0.9 WIDE

(E9) EASEMENT TO DRAIN WATER 1.5 WIDE



caddenshill.com.au/1800 833 822



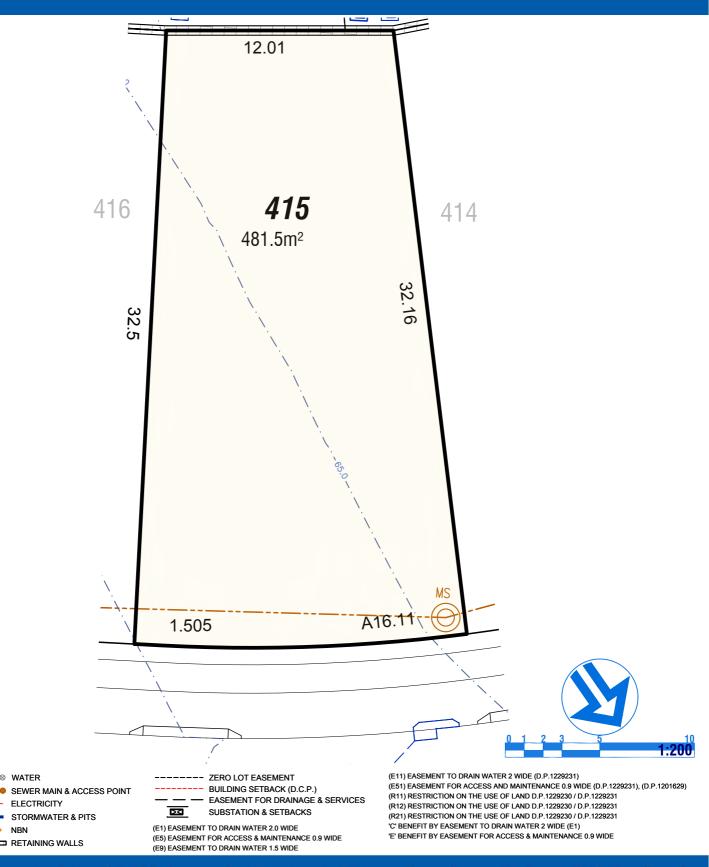




NBN

Legend







■ WATER


NBN

ELECTRICITY

Legend









■ WATER


NBN

Legend





.... ....






Legend










NBN

Legend







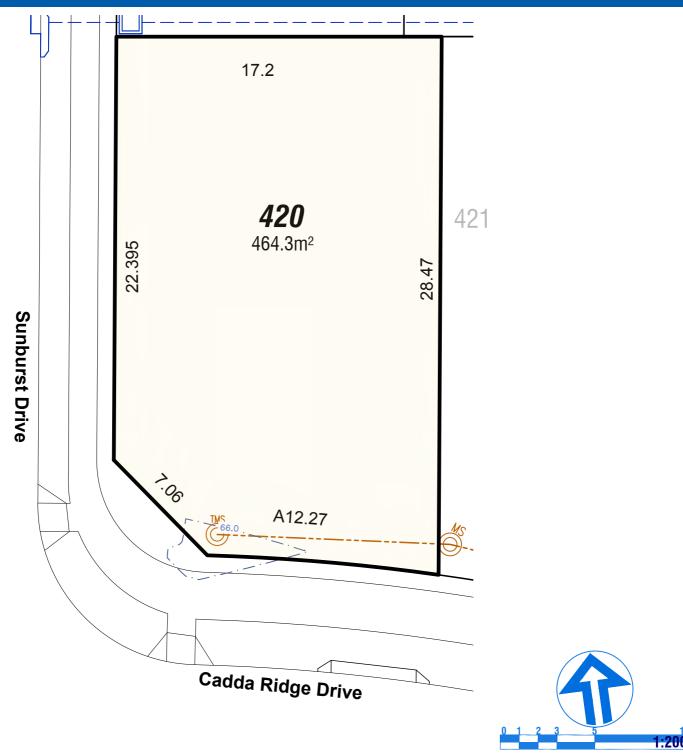
■ WATER

NBN

Legend









Caddens Hill

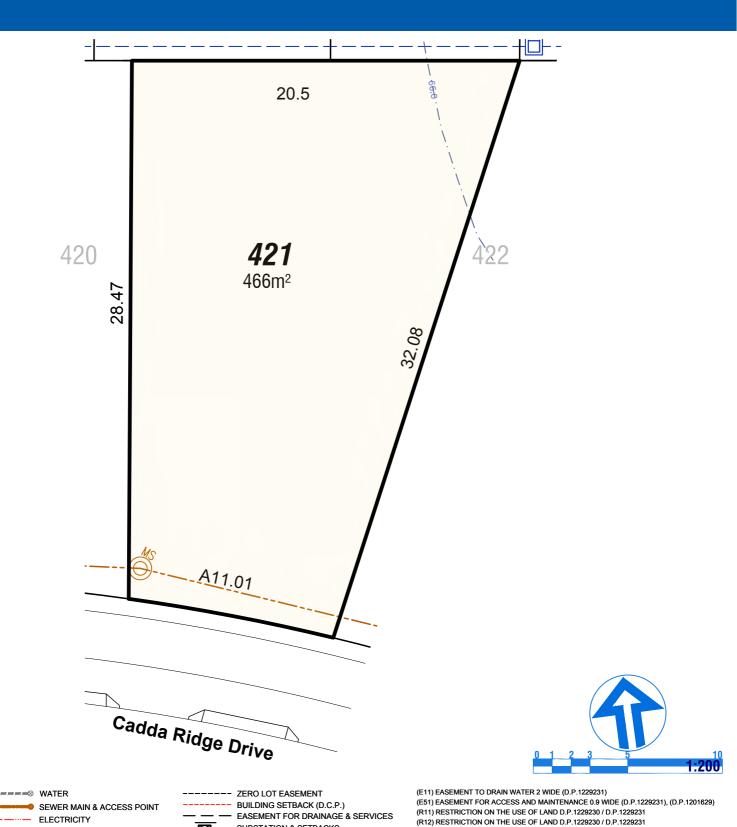


(E9) EASEMENT TO DRAIN WATER 1.5 WIDE

(E11) EASEMENT TO DRAIN WATER 2 WIDE (D.P.1229231) (E51) EASEMENT FOR ACCESS AND MAINTENANCE 0.9 WIDE (D.P.1229231), (D.P.1201629) (R11) RESTRICTION ON THE USE OF LAND D.P.1229230 / D.P.1229231 (R12) RESTRICTION ON THE USE OF LAND D.P.1229230 / D.P.1229231 (R21) RESTRICTION ON THE USE OF LAND D.P.1229230 / D.P.1229231 'C' BENEFIT BY EASEMENT TO DRAIN WATER 2 WIDE (E1)









STORMWATER & PITS

 ☐ RETAINING WALLS

NBN

Legend

This plan is provided solely for the purpose of providing an impression of the concept relating to the proposed development called 'Caddens Hill', as well as the approximate location of existing and proposed third party facilities, services or destinations, and is not intended to be used for any other purpose. Legacy Group does not make any representation or give any warranty in relation to the future development of the site, the staging of any future development or the current or future location or existence of any facilities, services or destinations. The plan is based on the present intention of, and information available to, Legacy Group and the current known requirements of relevant authorities at the time of creation of the plan and details may change due to future circumstances. Any indications of distance or size are approximate and for indicative purposes only, and are not to scale. The plan and any matters shown on or inferred from it do not give rise to a legally binding obligation on or representation or warranty by Legacy Group. Legacy Group accepts no liability for any loss or damage arising as a result of any reliance on this plan or its contents.

(R21) RESTRICTION ON THE USE OF LAND D.P.1229230 / D.P.1229231 'C' BENEFIT BY EASEMENT TO DRAIN WATER 2 WIDE (E1)

22

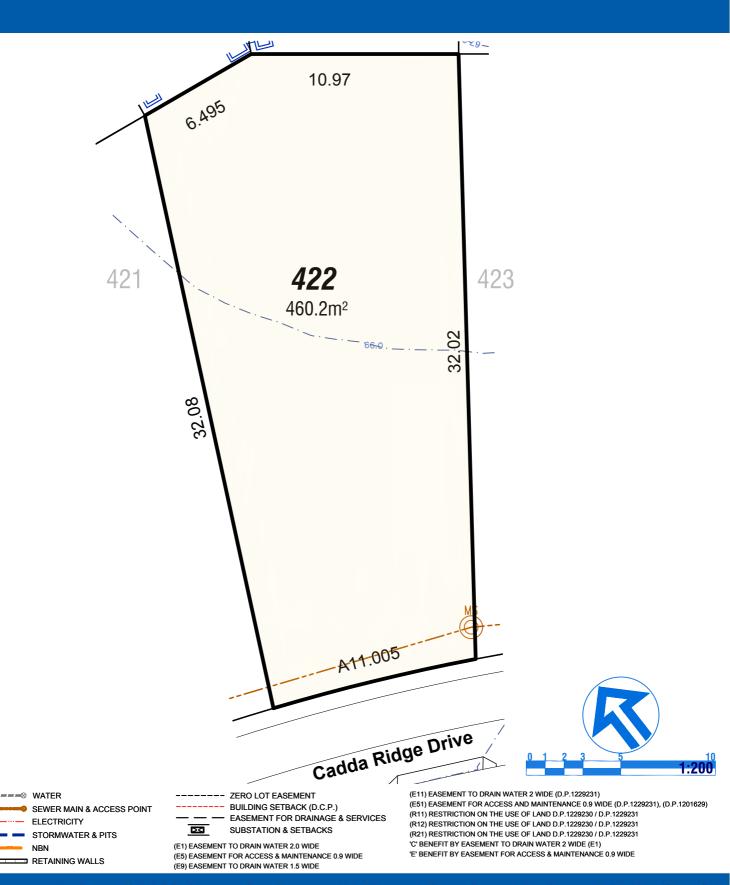
SUBSTATION & SETBACKS

(E5) EASEMENT FOR ACCESS & MAINTENANCE 0.9 WIDE

(E1) EASEMENT TO DRAIN WATER 2.0 WIDE

(E9) EASEMENT TO DRAIN WATER 1.5 WIDE







Legend

Caddens Hill

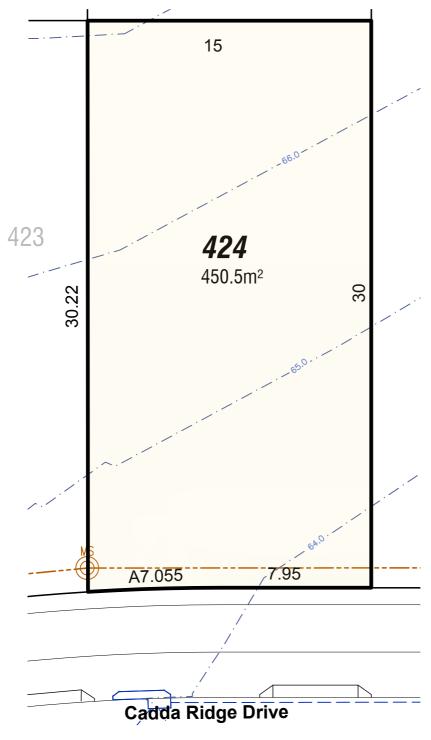






Legend







Legend

--⊗ WATER **SEWER MAIN & ACCESS POINT** ELECTRICITY STORMWATER & PITS NBN ■ RETAINING WALLS

ZERO LOT EASEMENT BUILDING SETBACK (D.C.P.) **EASEMENT FOR DRAINAGE & SERVICES** 23 SUBSTATION & SETBACKS

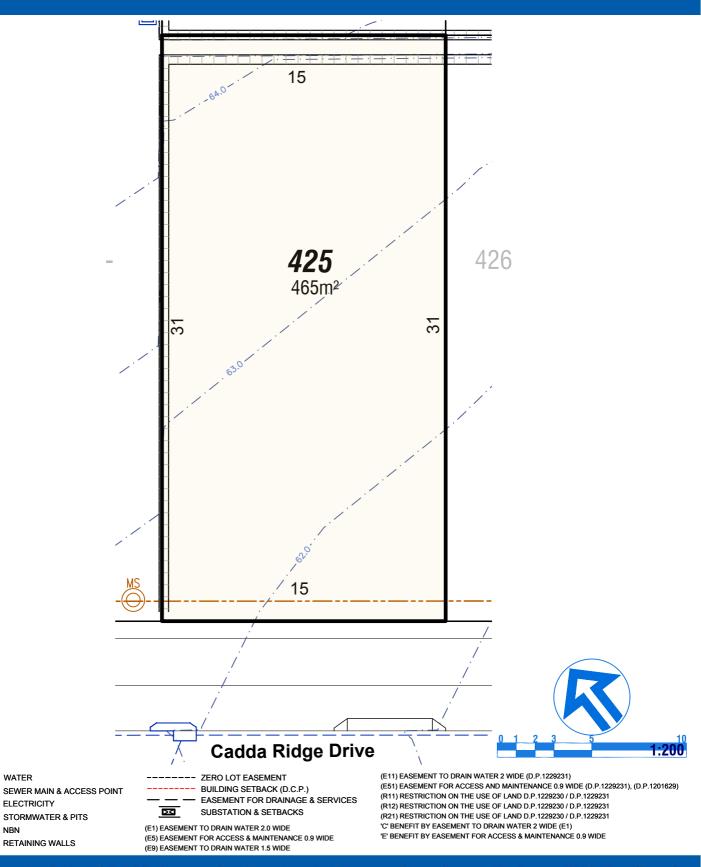
(E1) EASEMENT TO DRAIN WATER 2.0 WIDE (E5) EASEMENT FOR ACCESS & MAINTENANCE 0.9 WIDE (E9) EASEMENT TO DRAIN WATER 1.5 WIDE

(E11) EASEMENT TO DRAIN WATER 2 WIDE (D.P.1229231) (E51) EASEMENT FOR ACCESS AND MAINTENANCE 0.9 WIDE (D.P.1229231), (D.P.1201629) (R11) RESTRICTION ON THE USE OF LAND D.P.1229230 / D.P.1229231 (R12) RESTRICTION ON THE USE OF LAND D.P.1229230 / D.P.1229231 (R21) RESTRICTION ON THE USE OF LAND D.P.1229230 / D.P.1229231

'C' BENEFIT BY EASEMENT TO DRAIN WATER 2 WIDE (E1)









==⊗ WATER

NBN

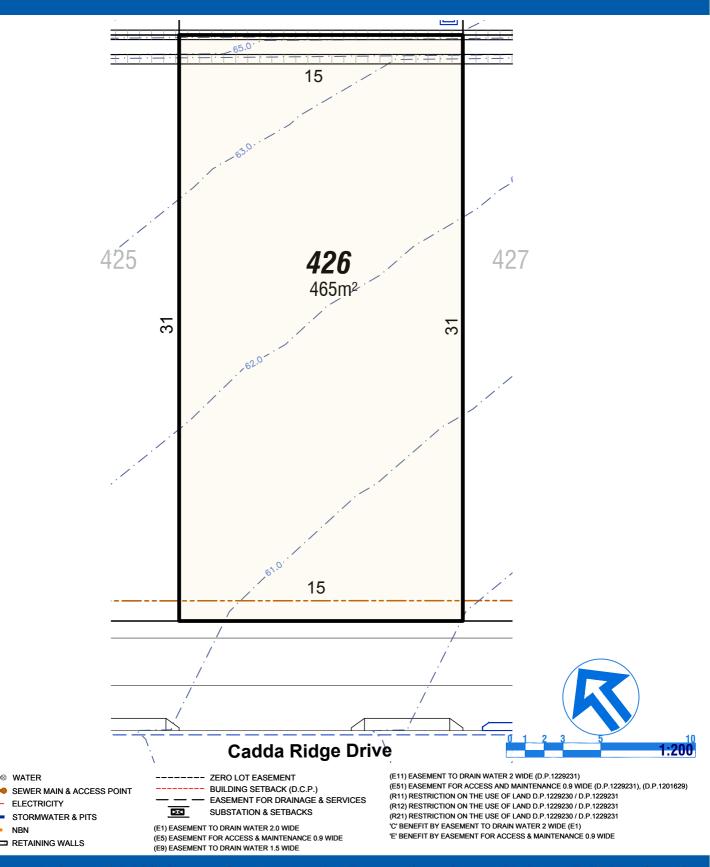
ELECTRICITY

■ RETAINING WALLS

Legend









■ WATER


NBN

ELECTRICITY

Legend









■ WATER

NBN

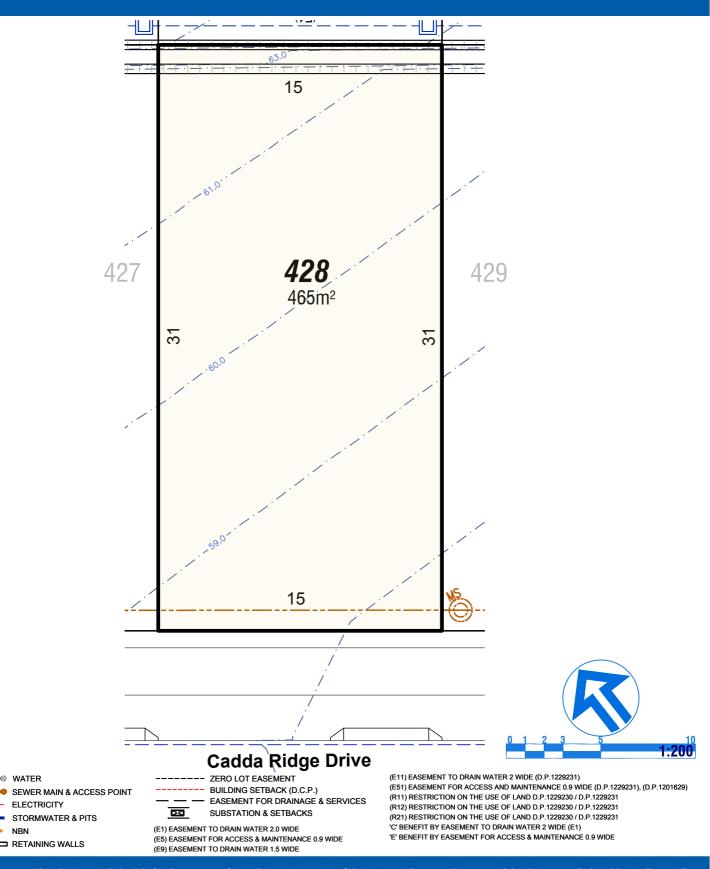
ELECTRICITY

Legend



caddenshill.com.au/1800 833 822







■ WATER

NBN

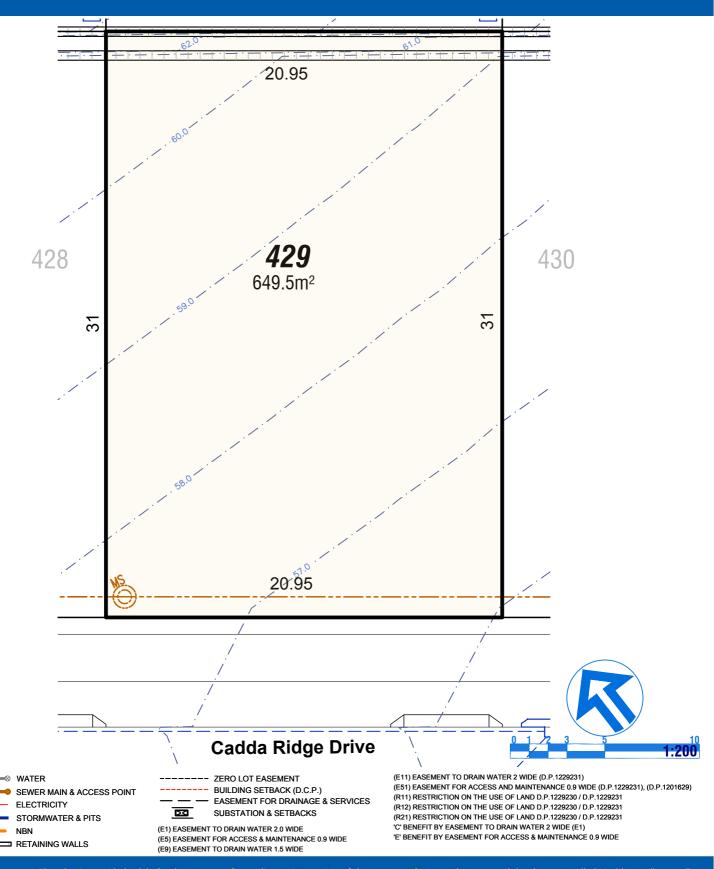
ELECTRICITY

Legend





.... ....






Legend



.... ......






Legend

Caddens Hill







BUILDING SETBACK (D.C.P.) **EASEMENT FOR DRAINAGE & SERVICES** 23 SUBSTATION & SETBACKS

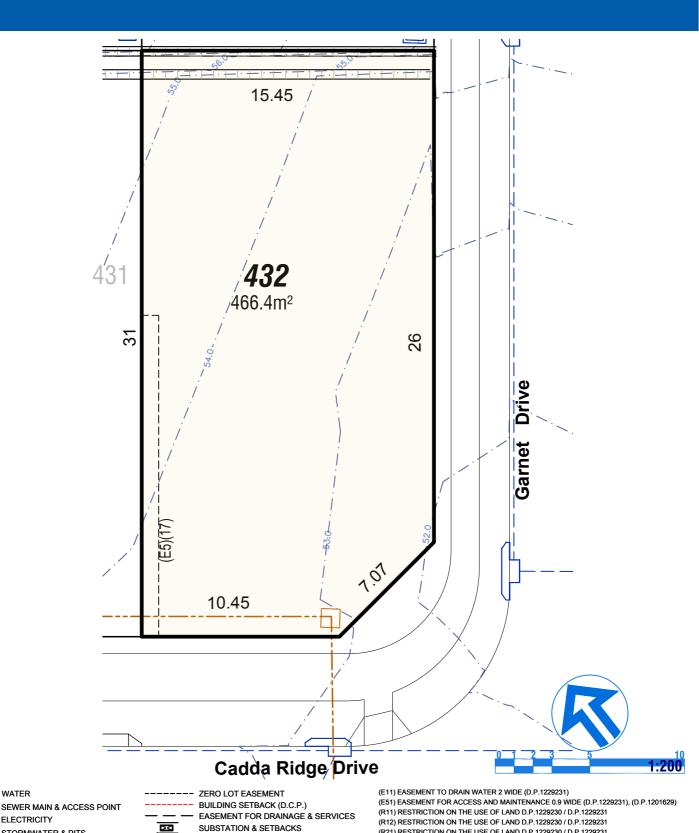
(E1) EASEMENT TO DRAIN WATER 2.0 WIDE (E5) EASEMENT FOR ACCESS & MAINTENANCE 0.9 WIDE (E9) EASEMENT TO DRAIN WATER 1.5 WIDE

(E51) EASEMENT FOR ACCESS AND MAINTENANCE 0.9 WIDE (D.P.1229231), (D.P.1201629) (R11) RESTRICTION ON THE USE OF LAND D.P.1229230 / D.P.1229231 (R12) RESTRICTION ON THE USE OF LAND D.P.1229230 / D.P.1229231 (R21) RESTRICTION ON THE USE OF LAND D.P.1229230 / D.P.1229231 'C' BENEFIT BY EASEMENT TO DRAIN WATER 2 WIDE (E1)



Legend







WATER

NBN

ELECTRICITY

STORMWATER & PITS

■ RETAINING WALLS

Legend

This plan is provided solely for the purpose of providing an impression of the concept relating to the proposed development called 'Caddens Hill', as well as the approximate location of existing and proposed third party facilities, services or destinations, and is not intended to be used for any other purpose. Legacy Group does not make any representation or give any warranty in relation to the future development of the site, the staging of any future development or the current or future location or existence of any facilities, services or destinations. The plan is based on the present intention of, and information available to, Legacy Group and the current known requirements of relevant authorities at the time of creation of the plan and details may change due to future circumstances. Any indications of distance or size are approximate and for indicative purposes only, and are not to scale. The plan and any matters shown on or inferred from it do not give rise to a legally binding obligation on or representation or warranty by Legacy Group. Legacy Group accepts no liability for any loss or damage arising as a result of any reliance on this plan or its contents.

(E1) EASEMENT TO DRAIN WATER 2.0 WIDE

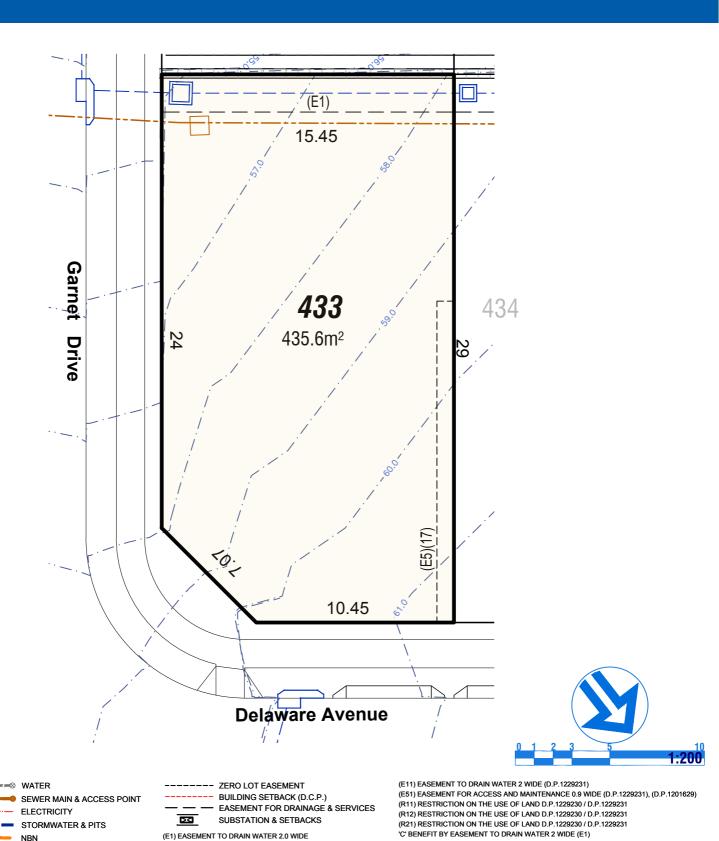
(E9) EASEMENT TO DRAIN WATER 1.5 WIDE

(E5) EASEMENT FOR ACCESS & MAINTENANCE 0.9 WIDE

(R21) RESTRICTION ON THE USE OF LAND D.P.1229230 / D.P.1229231 'C' BENEFIT BY EASEMENT TO DRAIN WATER 2 WIDE (E1)







Caddens Hill



NBN

■ RETAINING WALLS

Legend

This plan is provided solely for the purpose of providing an impression of the concept relating to the proposed development called 'Caddens Hill', as well as the approximate location of existing and proposed third party facilities, services or destinations, and is not intended to be used for any other purpose. Legacy Group does not make any representation or give any warranty in relation to the future development of the site, the staging of any future development or the current or future location or existence of any facilities, services or destinations. The plan is based on the present intention of, and information available to, Legacy Group and the current known requirements of relevant authorities at the time of creation of the plan and details may change due to future circumstances. Any indications of distance or size are approximate and for indicative purposes only, and are not to scale. The plan and any matters shown on or inferred from it do not give rise to a legally binding obligation on or representation or warranty by Legacy Group. Legacy Group accepts no liability for any loss or damage arising as a result of any reliance on this plan or its contents.

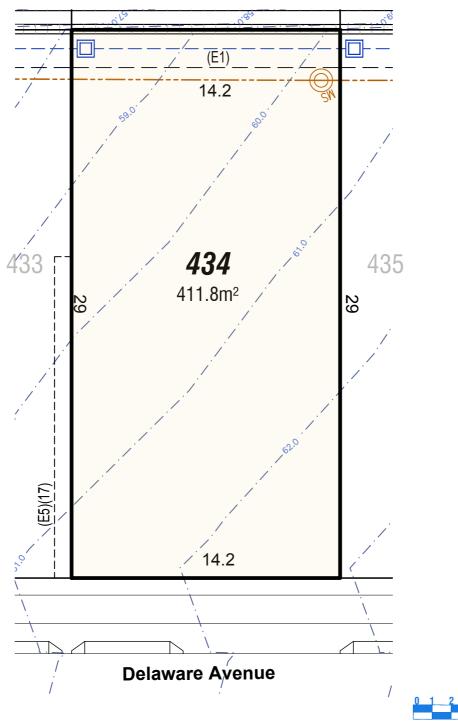
(E5) EASEMENT FOR ACCESS & MAINTENANCE 0.9 WIDE

(E9) EASEMENT TO DRAIN WATER 1.5 WIDE











■ WATER

ZERO LOT EASEMENT BUILDING SETBACK (D.C.P.) **EASEMENT FOR DRAINAGE & SERVICES** 23 SUBSTATION & SETBACKS

(E1) EASEMENT TO DRAIN WATER 2.0 WIDE (E5) EASEMENT FOR ACCESS & MAINTENANCE 0.9 WIDE (E9) EASEMENT TO DRAIN WATER 1.5 WIDE


(E11) EASEMENT TO DRAIN WATER 2 WIDE (D.P.1229231) (E51) EASEMENT FOR ACCESS AND MAINTENANCE 0.9 WIDE (D.P.1229231), (D.P.1201629) (R11) RESTRICTION ON THE USE OF LAND D.P.1229230 / D.P.1229231 (R12) RESTRICTION ON THE USE OF LAND D.P.1229230 / D.P.1229231 (R21) RESTRICTION ON THE USE OF LAND D.P.1229230 / D.P.1229231 'C' BENEFIT BY EASEMENT TO DRAIN WATER 2 WIDE (E1)



Legend










Legend

Caddens Hill



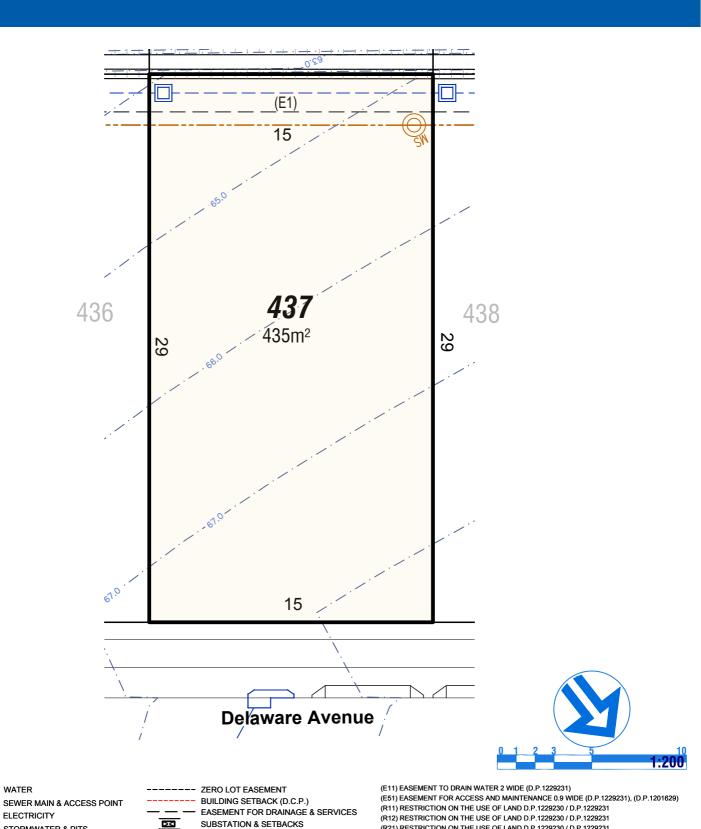
...........





Legend







Legend

==⊗ WATER

NBN

STORMWATER & PITS

■ RETAINING WALLS

This plan is provided solely for the purpose of providing an impression of the concept relating to the proposed development called 'Caddens Hill', as well as the approximate location of existing and proposed third party facilities, services or destinations, and is not intended to be used for any other purpose. Legacy Group does not make any representation or give any warranty in relation to the future development of the site, the staging of any future development or the current or future location or existence of any facilities, services or destinations. The plan is based on the present intention of, and information available to, Legacy Group and the current known requirements of relevant authorities at the time of creation of the plan and details may change due to future circumstances. Any indications of distance or size are approximate and for indicative purposes only, and are not to scale. The plan and any matters shown on or inferred from it do not give rise to a legally binding obligation on or representation or warranty by Legacy Group. Legacy Group accepts no liability for any loss or damage arising as a result of any reliance on this plan or its contents.

(E1) EASEMENT TO DRAIN WATER 2.0 WIDE

(E9) EASEMENT TO DRAIN WATER 1.5 WIDE

(E5) EASEMENT FOR ACCESS & MAINTENANCE 0.9 WIDE

(R21) RESTRICTION ON THE USE OF LAND D.P.1229230 / D.P.1229231 'C' BENEFIT BY EASEMENT TO DRAIN WATER 2 WIDE (E1)

'E' BENEFIT BY EASEMENT FOR ACCESS & MAINTENANCE 0.9 WIDE







■ WATER

NBN

■ RETAINING WALLS

Legend

Caddens Hill

This plan is provided solely for the purpose of providing an impression of the concept relating to the proposed development called 'Caddens Hill', as well as the approximate location of existing and proposed third party facilities, services or destinations, and is not intended to be used for any other purpose. Legacy Group does not make any representation or give any warranty in relation to the future development of the site, the staging of any future development or the current or future location or existence of any facilities, services or destinations. The plan is based on the present intention of, and information available to, Legacy Group and the current known requirements of relevant authorities at the time of creation of the plan and details may change due to future circumstances. Any indications of distance or size are approximate and for indicative purposes only, and are not to scale. The plan and any matters shown on or inferred from it do not give rise to a legally binding obligation on or representation or warranty by Legacy Group. Legacy Group accepts no liability for any loss or damage arising as a result of any reliance on this plan or its contents.

(E1) EASEMENT TO DRAIN WATER 2.0 WIDE


(E9) EASEMENT TO DRAIN WATER 1.5 WIDE

(E5) EASEMENT FOR ACCESS & MAINTENANCE 0.9 WIDE

'C' BENEFIT BY EASEMENT TO DRAIN WATER 2 WIDE (E1)



caddenshill.com.au/1800 833 822



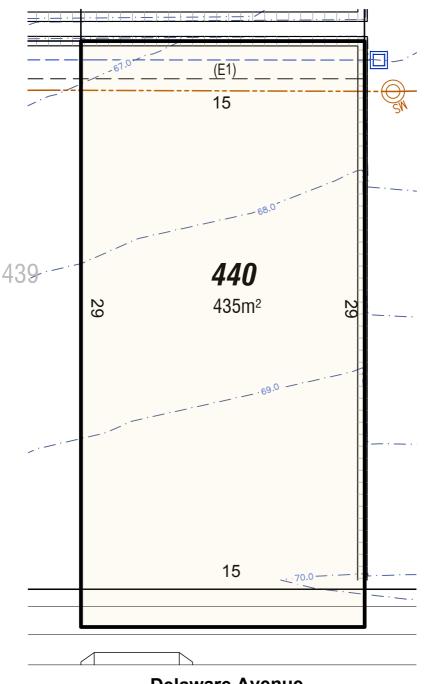


==⊗ WATER

NBN

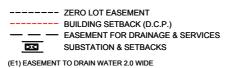
Legend











(E5) EASEMENT FOR ACCESS & MAINTENANCE 0.9 WIDE

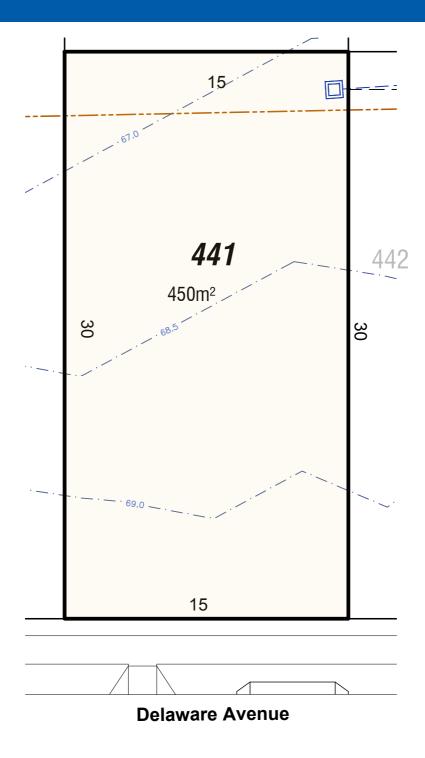
(E9) EASEMENT TO DRAIN WATER 1.5 WIDE

(E11) EASEMENT TO DRAIN WATER 2 WIDE (D.P.1229231) (E51) EASEMENT FOR ACCESS AND MAINTENANCE 0.9 WIDE (D.P.1229231), (D.P.1201629) (R11) RESTRICTION ON THE USE OF LAND D.P.1229230 / D.P.1229231 (R12) RESTRICTION ON THE USE OF LAND D.P.1229230 / D.P.1229231 (R21) RESTRICTION ON THE USE OF LAND D.P.1229230 / D.P.1229231 'C' BENEFIT BY EASEMENT TO DRAIN WATER 2 WIDE (E1)







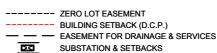


Caddens Hill









(E1) EASEMENT TO DRAIN WATER 2.0 WIDE (E5) EASEMENT FOR ACCESS & MAINTENANCE 0.9 WIDE (E9) EASEMENT TO DRAIN WATER 1.5 WIDE

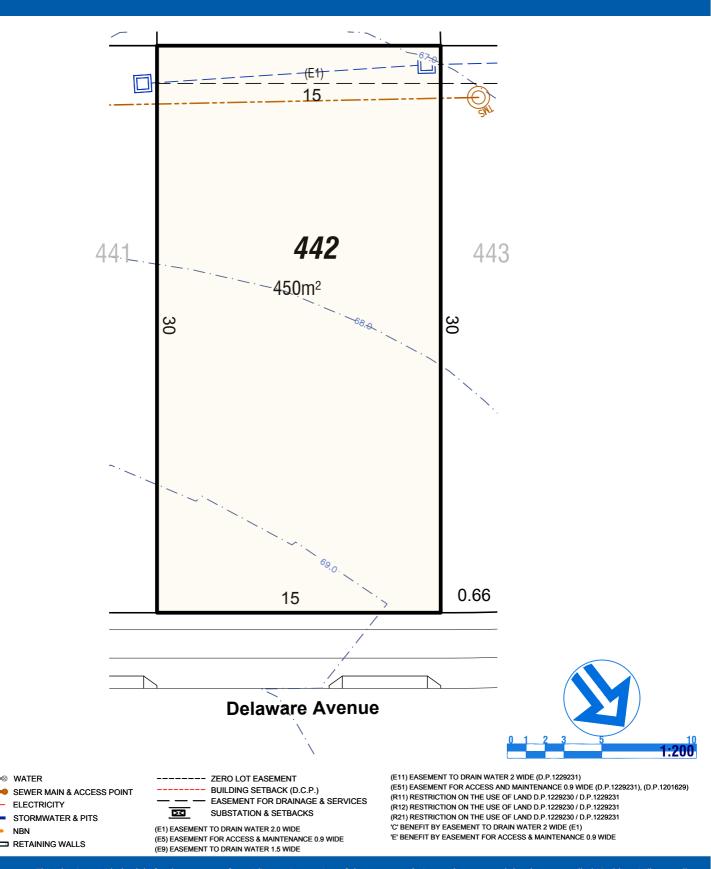
(E11) EASEMENT TO DRAIN WATER 2 WIDE (D.P.1229231) (E51) EASEMENT FOR ACCESS AND MAINTENANCE 0.9 WIDE (D.P.1229231), (D.P.1201629) (R11) RESTRICTION ON THE USE OF LAND D.P.1229230 / D.P.1229231 (R12) RESTRICTION ON THE USE OF LAND D.P.1229230 / D.P.1229231 (R21) RESTRICTION ON THE USE OF LAND D.P.1229230 / D.P.1229231

'E' BENEFIT BY EASEMENT FOR ACCESS & MAINTENANCE 0.9 WIDE

'C' BENEFIT BY EASEMENT TO DRAIN WATER 2 WIDE (E1)









===⊗ WATER

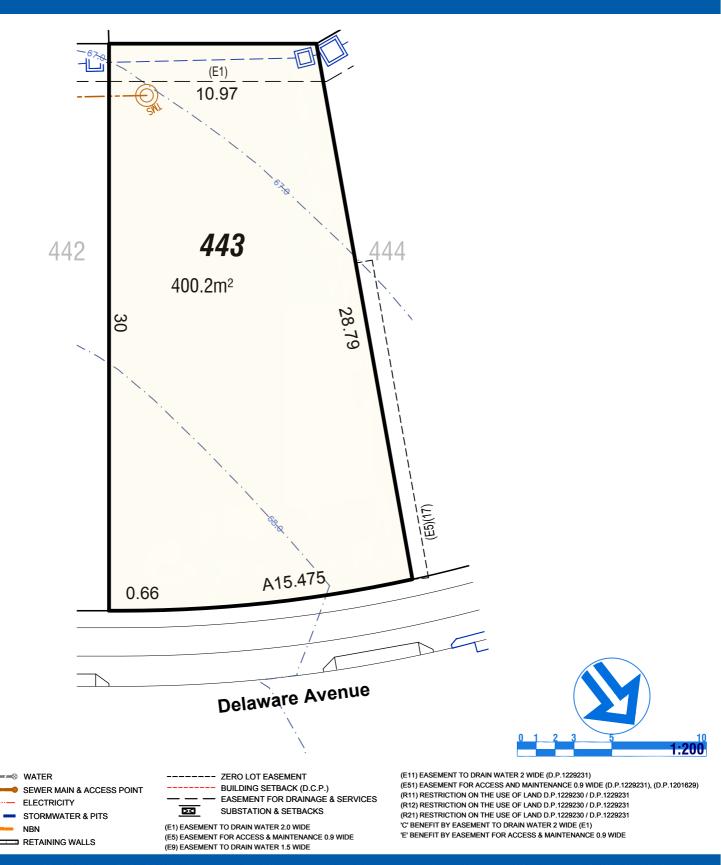
NBN

Legend



caddenshill.com.au/1800 833 822

.... .....

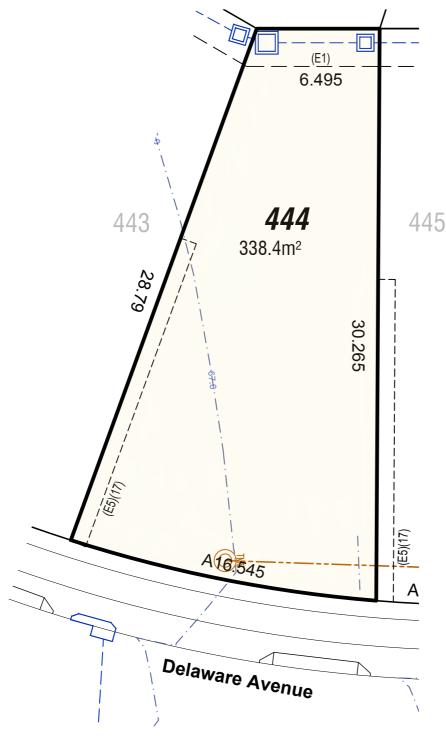




Legend



Cnr of Cadda Ridge Drive & O'Connell Lane, Caddens caddenshill.com.au/1800 833 822







SEWER MAIN & ACCESS POINT
ELECTRICITY
STORMWATER & PITS
NBN
RETAINING WALLS

----- ZER ----- BUIL - - EAS

ZERO LOT EASEMENT
BUILDING SETBACK (D.C.P.)
EASEMENT FOR DRAINAGE & SERVICES
SUBSTATION & SETBACKS

(E1) EASEMENT TO DRAIN WATER 2.0 WIDE

(E5) EASEMENT FOR ACCESS & MAINTENANCE 0.9 WIDE (E9) EASEMENT TO DRAIN WATER 1.5 WIDE (E11) EASEMENT TO DRAIN WATER 2 WIDE (D.P.1229231)

(E51) EASEMENT FOR ACCESS AND MAINTENANCE 0.9 WIDE (D.P.1229231), (D.P.1201629)

(R11) RESTRICTION ON THE USE OF LAND D.P.1229230 / D.P.1229231

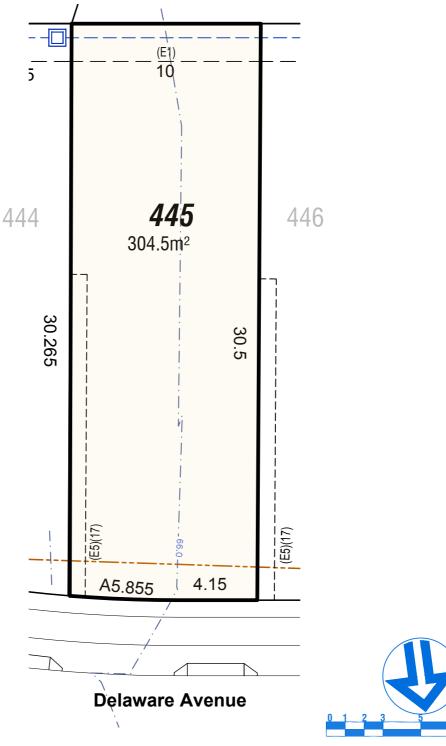
(R12) RESTRICTION ON THE USE OF LAND D.P.1229230 / D.P.1229231 (R21) RESTRICTION ON THE USE OF LAND D.P.1229230 / D.P.1229231

(R21) RESTRICTION ON THE USE OF LAND D.P.1229230 / D.P.1229231
'C' BENEFIT BY EASEMENT TO DRAIN WATER 2 WIDE (E1)

'E' BENEFIT BY EASEMENT FOR ACCESS & MAINTENANCE 0.9 WIDE









==⊗ WATER SEWER MAIN & ACCESS POINT ELECTRICITY STORMWATER & PITS NBN ■ RETAINING WALLS

ZERO LOT EASEMENT BUILDING SETBACK (D.C.P.) **EASEMENT FOR DRAINAGE & SERVICES** 23 SUBSTATION & SETBACKS

(E1) EASEMENT TO DRAIN WATER 2.0 WIDE (E5) EASEMENT FOR ACCESS & MAINTENANCE 0.9 WIDE

(E9) EASEMENT TO DRAIN WATER 1.5 WIDE

(E11) EASEMENT TO DRAIN WATER 2 WIDE (D.P.1229231)

(E51) EASEMENT FOR ACCESS AND MAINTENANCE 0.9 WIDE (D.P.1229231), (D.P.1201629) (R11) RESTRICTION ON THE USE OF LAND D.P.1229230 / D.P.1229231

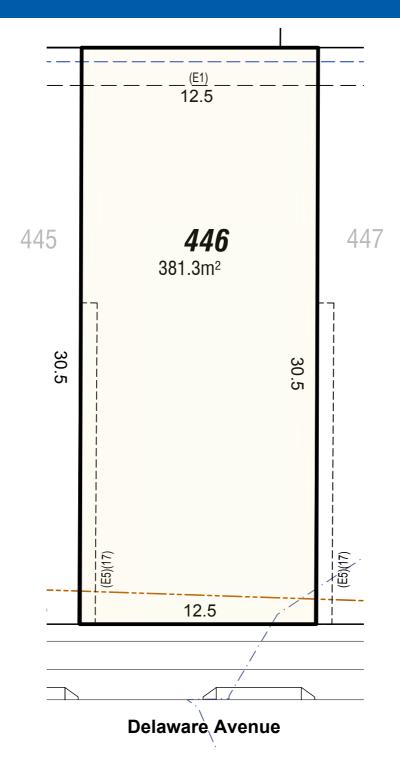
(R12) RESTRICTION ON THE USE OF LAND D.P.1229230 / D.P.1229231 (R21) RESTRICTION ON THE USE OF LAND D.P.1229230 / D.P.1229231

'C' BENEFIT BY EASEMENT TO DRAIN WATER 2 WIDE (E1)





.....





Legend

SEWER MAIN & ACCESS POINT
ELECTRICITY
STORMWATER & PITS
NBN
RETAINING WALLS

ZERO LOT EASEMENT
BUILDING SETBACK (D.C.P.)
SASEMENT FOR DRAINAGE & SERVICES
SUBSTATION & SETBACKS


(E1) EASEMENT TO DRAIN WATER 2.0 WIDE (E5) EASEMENT FOR ACCESS & MAINTENANCE 0.9 WIDE (E9) EASEMENT TO DRAIN WATER 1.5 WIDE (E11) EASEMENT TO DRAIN WATER 2 WIDE (D.P.1229231)
(E51) EASEMENT FOR ACCESS AND MAINTENANCE 0.9 WIDE (D.P.1229231), (D.P.1201629)
(R11) RESTRICTION ON THE USE OF LAND D.P.1229230 / D.P.1229231
(R12) RESTRICTION ON THE USE OF LAND D.P.1229230 / D.P.1229231
(R21) RESTRICTION ON THE USE OF LAND D.P.1229230 / D.P.1229231

'C' BENEFIT BY EASEMENT TO DRAIN WATER 2 WIDE (E1)
'E' BENEFIT BY EASEMENT FOR ACCESS & MAINTENANCE 0.9 WIDE





.... ....

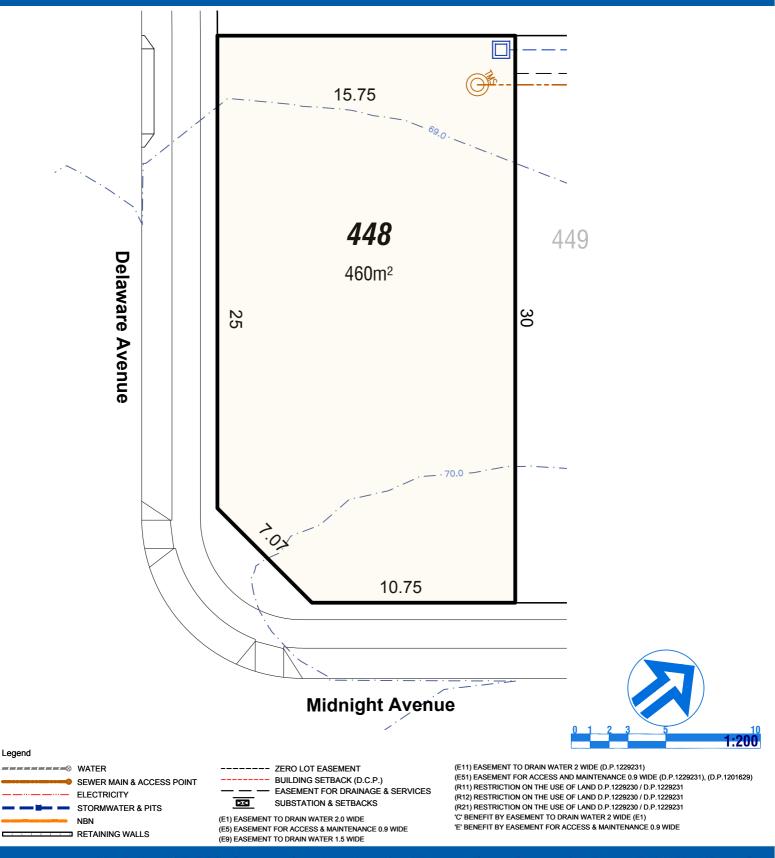




Legend




Cnr of Cadda Ridge Drive & O'Connell Lane, Caddens caddenshill.com.au/1800 833 822











STORMWATER & PITS NBN ■ RETAINING WALLS

ZERO LOT EASEMENT BUILDING SETBACK (D.C.P.)

**EASEMENT FOR DRAINAGE & SERVICES** 23 SUBSTATION & SETBACKS

(E1) EASEMENT TO DRAIN WATER 2.0 WIDE (E5) EASEMENT FOR ACCESS & MAINTENANCE 0.9 WIDE (E9) EASEMENT TO DRAIN WATER 1.5 WIDE

(E11) EASEMENT TO DRAIN WATER 2 WIDE (D.P.1229231)

(E51) EASEMENT FOR ACCESS AND MAINTENANCE 0.9 WIDE (D.P.1229231), (D.P.1201629)

(R11) RESTRICTION ON THE USE OF LAND D.P.1229230 / D.P.1229231

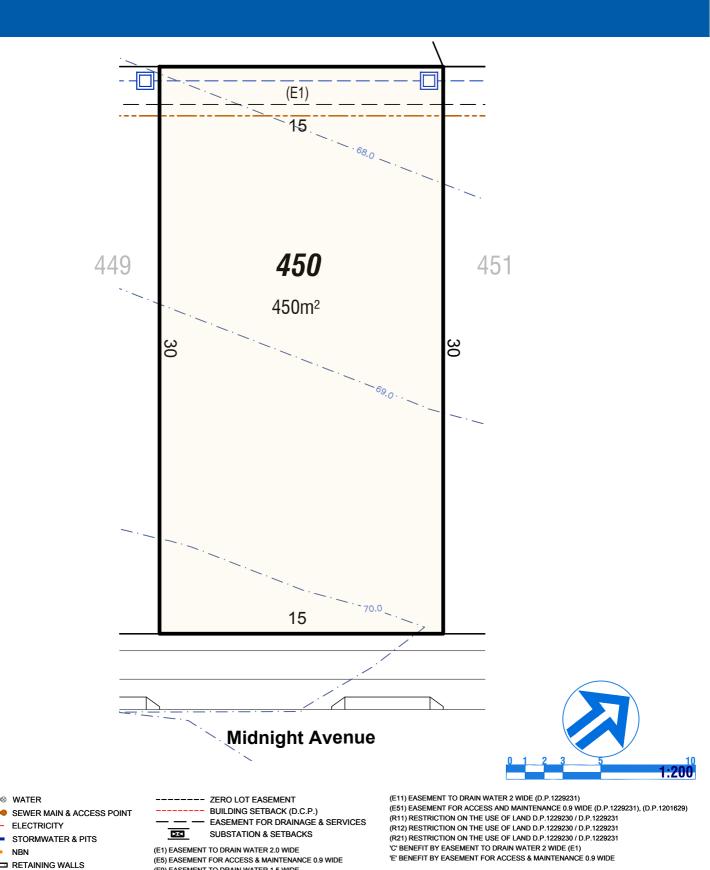
(R12) RESTRICTION ON THE USE OF LAND D.P.1229230 / D.P.1229231 (R21) RESTRICTION ON THE USE OF LAND D.P.1229230 / D.P.1229231

'C' BENEFIT BY EASEMENT TO DRAIN WATER 2 WIDE (E1)



Legend







■ WATER

NBN

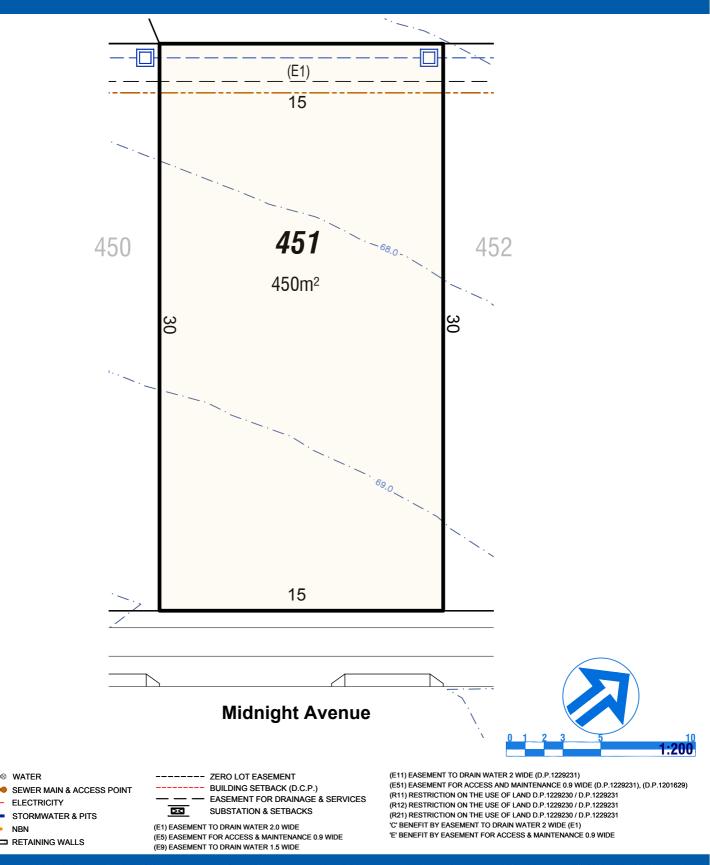
Legend

Caddens Hill

This plan is provided solely for the purpose of providing an impression of the concept relating to the proposed development called 'Caddens Hill', as well as the approximate location of existing and proposed third party facilities, services or destinations, and is not intended to be used for any other purpose. Legacy Group does not make any representation or give any warranty in relation to the future development of the site, the staging of any future development or the current or future location or existence of any facilities, services or destinations. The plan is based on the present intention of, and information available to, Legacy Group and the current known requirements of relevant authorities at the time of creation of the plan and details may change due to future circumstances. Any indications of distance or size are approximate and for indicative purposes only, and are not to scale. The plan and any matters shown on or inferred from it do not give rise to a legally binding obligation on or representation or warranty by Legacy Group. Legacy Group accepts no liability for any loss or damage arising as a result of any reliance on this plan or its contents.

(E9) EASEMENT TO DRAIN WATER 1.5 WIDE







■ WATER

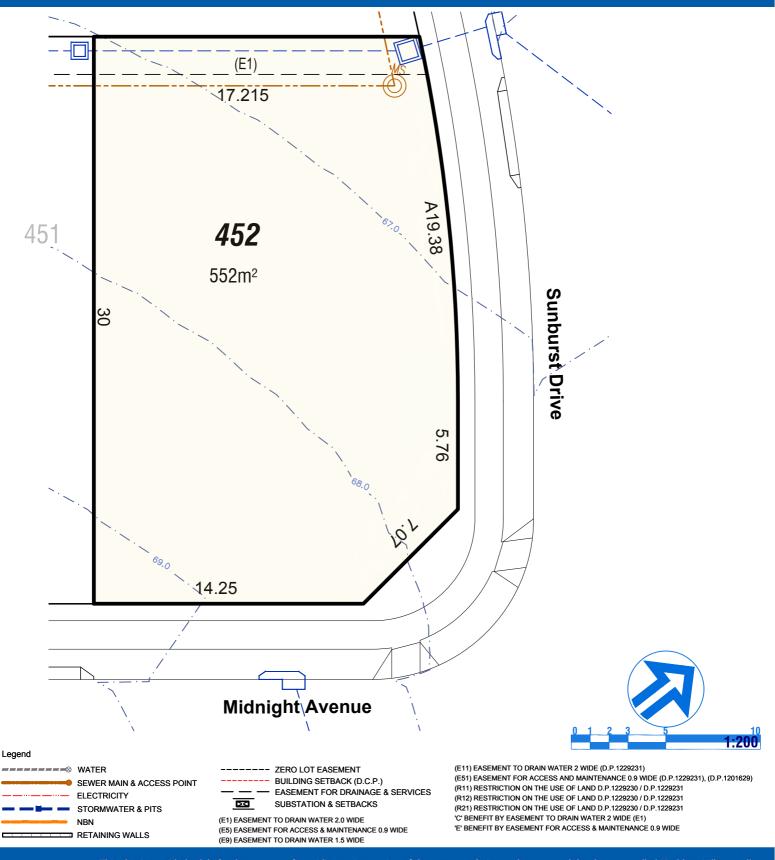
NBN

ELECTRICITY

Legend



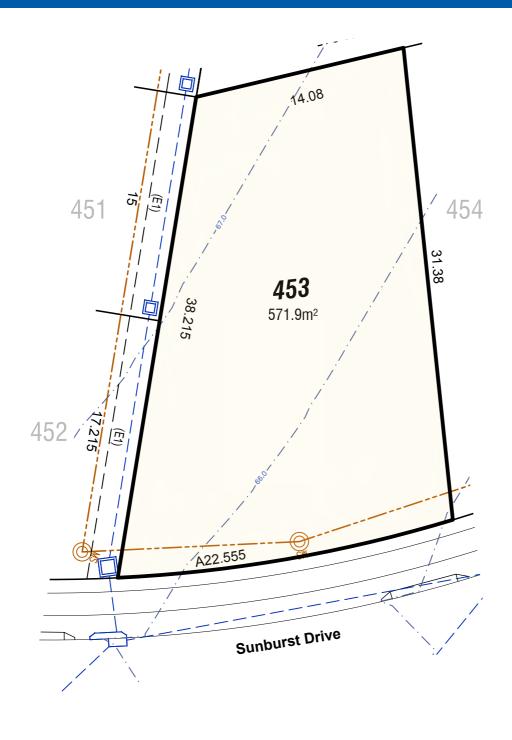
.... ....









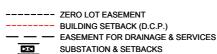


Caddens Hill





■ WATER SEWER MAIN & ACCESS POINT ELECTRICITY STORMWATER & PITS NBN ■ RETAINING WALLS



(E1) EASEMENT TO DRAIN WATER 2.0 WIDE (E5) EASEMENT FOR ACCESS & MAINTENANCE 0.9 WIDE (E9) EASEMENT TO DRAIN WATER 1.5 WIDE

(E11) EASEMENT TO DRAIN WATER 2 WIDE (D.P.1229231) (E51) EASEMENT FOR ACCESS AND MAINTENANCE 0.9 WIDE (D.P.1229231), (D.P.1201629) (R11) RESTRICTION ON THE USE OF LAND D.P.1229230 / D.P.1229231 (R12) RESTRICTION ON THE USE OF LAND D.P.1229230 / D.P.1229231

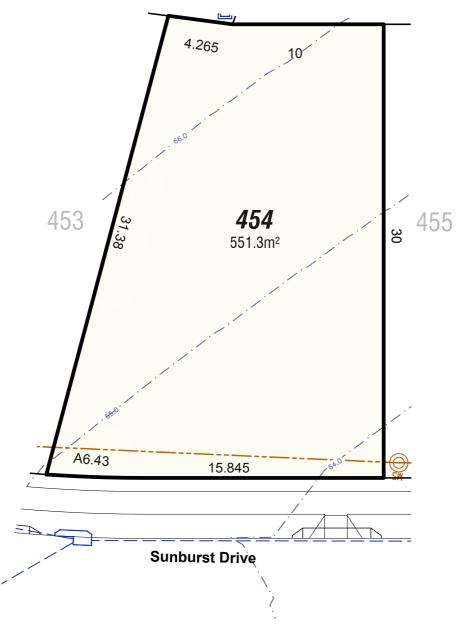
(R21) RESTRICTION ON THE USE OF LAND D.P.1229230 / D.P.1229231 'C' BENEFIT BY EASEMENT TO DRAIN WATER 2 WIDE (E1)

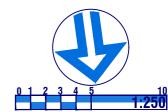






.... .....







SEWER MAIN & ACCESS POINT

ELECTRICITY

STORMWATER & PITS

NBN

RETAINING WALLS

----- ZERO LOT EASEMENT
------ BUILDING SETBACK (D.C.P.)
---- EASEMENT FOR DRAINAGE & SERVICES

SUBSTATION & SETBACKS

[E1] FASEMENT TO DRAIN WATER 2.0 WIDE

(E1) EASEMENT TO DRAIN WATER 2.0 WIDE (E5) EASEMENT FOR ACCESS & MAINTENANCE 0.9 WIDE (E9) EASEMENT TO DRAIN WATER 1.5 WIDE (E11) EASEMENT TO DRAIN WATER 2 WIDE (D.P.1229231)

(E51) EASEMENT FOR ACCESS AND MAINTENANCE 0.9 WIDE (D.P.1229231), (D.P.1201629)

(R11) RESTRICTION ON THE USE OF LAND D.P.1229230 / D.P.1229231


(R12) RESTRICTION ON THE USE OF LAND D.P.1229230 / D.P.1229231 (R21) RESTRICTION ON THE USE OF LAND D.P.1229230 / D.P.1229231

(R21) RESTRICTION ON THE USE OF LAND D.P.1229230 / D.P.122923 'C' BENEFIT BY EASEMENT TO DRAIN WATER 2 WIDE (E1)

'E' BENEFIT BY EASEMENT FOR ACCESS & MAINTENANCE 0.9 WIDE



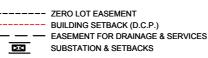






===⊗ WATER SEWER MAIN & ACCESS POINT ELECTRICITY STORMWATER & PITS NBN ☐ RETAINING WALLS

Caddens Hill



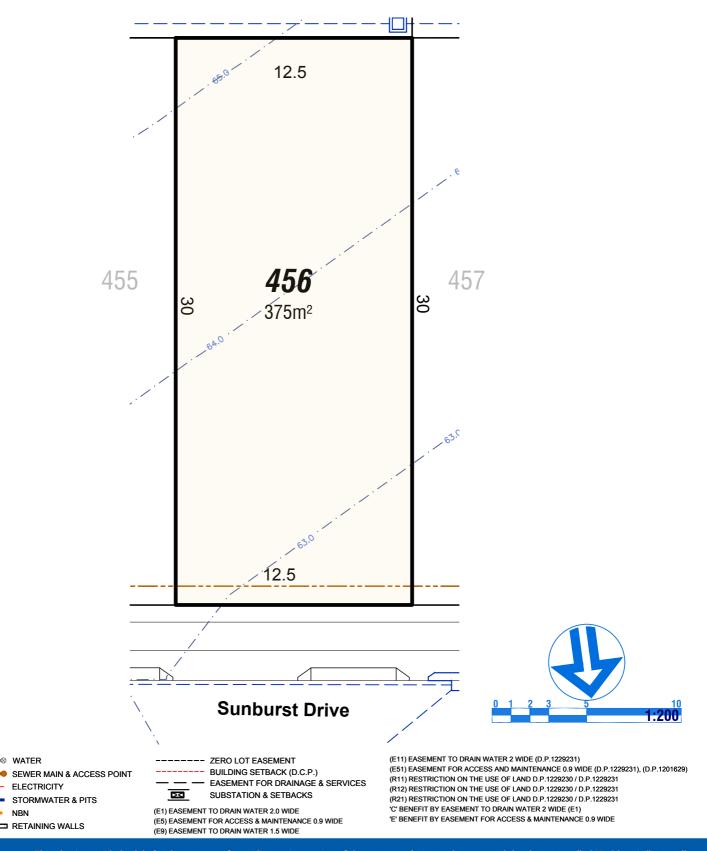
(E1) EASEMENT TO DRAIN WATER 2.0 WIDE (E5) EASEMENT FOR ACCESS & MAINTENANCE 0.9 WIDE (E9) EASEMENT TO DRAIN WATER 1.5 WIDE

(E11) EASEMENT TO DRAIN WATER 2 WIDE (D.P.1229231) (E51) EASEMENT FOR ACCESS AND MAINTENANCE 0.9 WIDE (D.P.1229231), (D.P.1201629) (R11) RESTRICTION ON THE USE OF LAND D.P.1229230 / D.P.1229231 (R12) RESTRICTION ON THE USE OF LAND D.P.1229230 / D.P.1229231 (R21) RESTRICTION ON THE USE OF LAND D.P.1229230 / D.P.1229231 'C' BENEFIT BY EASEMENT TO DRAIN WATER 2 WIDE (E1)

'E' BENEFIT BY EASEMENT FOR ACCESS & MAINTENANCE 0.9 WIDE









===⊗ WATER

NBN

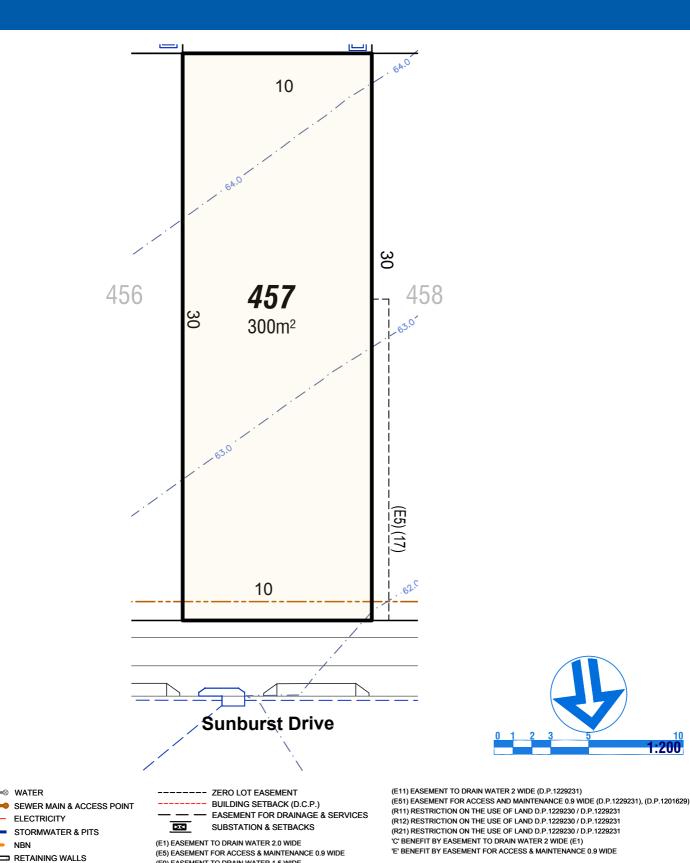
ELECTRICITY

Legend



caddenshill.com.au/1800 833 822

1:200





===⊗ WATER

NBN

ELECTRICITY

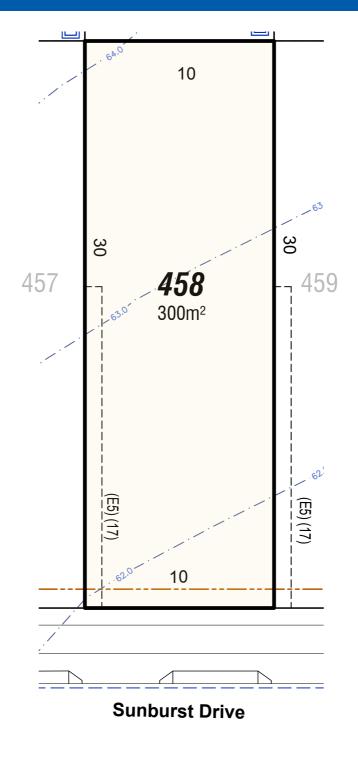
Legend

This plan is provided solely for the purpose of providing an impression of the concept relating to the proposed development called 'Caddens Hill', as well as the approximate location of existing and proposed third party facilities, services or destinations, and is not intended to be used for any other purpose. Legacy Group does not make any representation or give any warranty in relation to the future development of the site, the staging of any future development or the current or future location or existence of any facilities, services or destinations. The plan is based on the present intention of, and information available to, Legacy Group and the current known requirements of relevant authorities at the time of creation of the plan and details may change due to future circumstances. Any indications of distance or size are approximate and for indicative purposes only, and are not to scale. The plan and any matters shown on or inferred from it do not give rise to a legally binding obligation on or representation or warranty by Legacy Group. Legacy Group accepts no liability for any loss or damage arising as a result of any reliance on this plan or its contents.

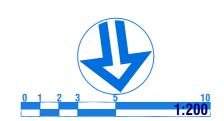
(E9) EASEMENT TO DRAIN WATER 1.5 WIDE







Caddens Hill



## Legend



ZERO LOT EASEMENT BUILDING SETBACK (D.C.P.) **EASEMENT FOR DRAINAGE & SERVICES** 23 SUBSTATION & SETBACKS

(E1) EASEMENT TO DRAIN WATER 2.0 WIDE (E5) EASEMENT FOR ACCESS & MAINTENANCE 0.9 WIDE (E9) EASEMENT TO DRAIN WATER 1.5 WIDE

(E11) EASEMENT TO DRAIN WATER 2 WIDE (D.P.1229231)

(E51) EASEMENT FOR ACCESS AND MAINTENANCE 0.9 WIDE (D.P.1229231), (D.P.1201629)

(R11) RESTRICTION ON THE USE OF LAND D.P.1229230 / D.P.1229231 (R12) RESTRICTION ON THE USE OF LAND D.P.1229230 / D.P.1229231

(R21) RESTRICTION ON THE USE OF LAND D.P.1229230 / D.P.1229231

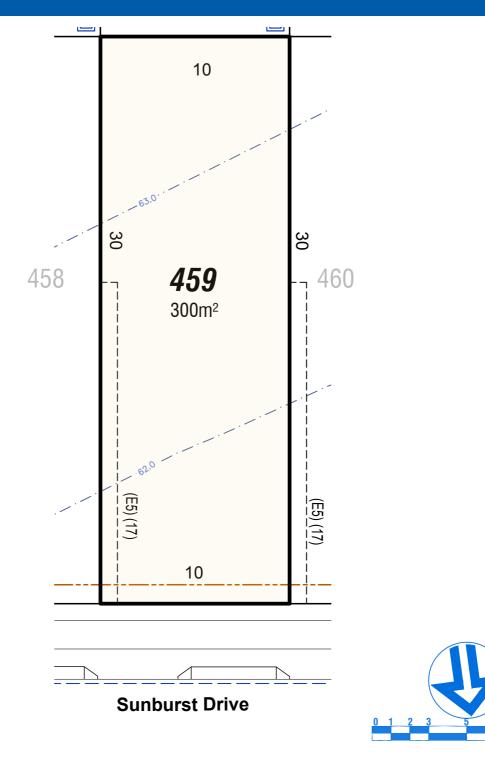
'C' BENEFIT BY EASEMENT TO DRAIN WATER 2 WIDE (E1)

'E' BENEFIT BY EASEMENT FOR ACCESS & MAINTENANCE 0.9 WIDE











 ☐ RETAINING WALLS

Caddens Hill

ZERO LOT EASEMENT BUILDING SETBACK (D.C.P.) **EASEMENT FOR DRAINAGE & SERVICES** 23 SUBSTATION & SETBACKS (E1) EASEMENT TO DRAIN WATER 2.0 WIDE

(E5) EASEMENT FOR ACCESS & MAINTENANCE 0.9 WIDE

(E9) EASEMENT TO DRAIN WATER 1.5 WIDE

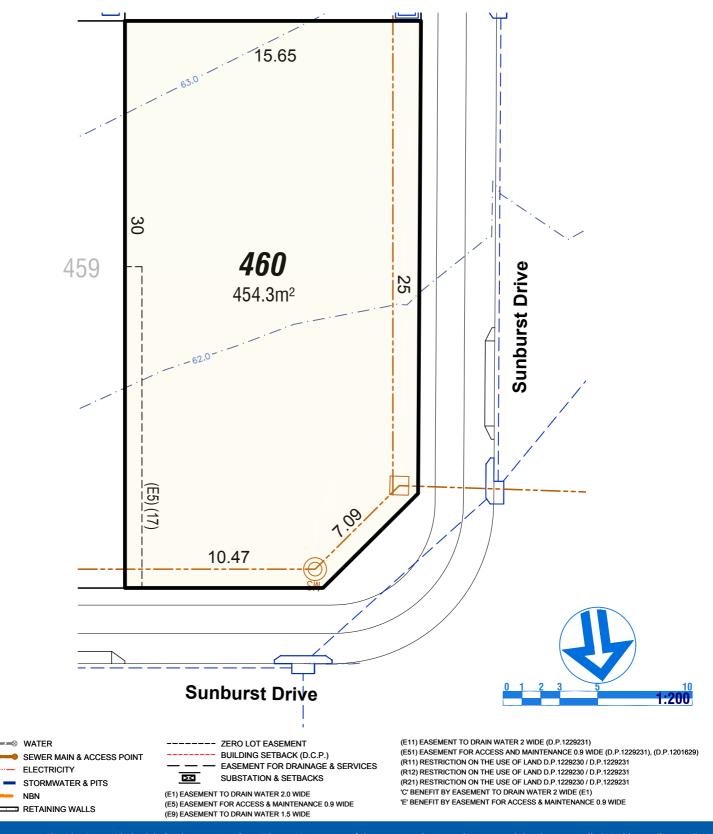
(E11) EASEMENT TO DRAIN WATER 2 WIDE (D.P.1229231) (E51) EASEMENT FOR ACCESS AND MAINTENANCE 0.9 WIDE (D.P.1229231), (D.P.1201629) (R11) RESTRICTION ON THE USE OF LAND D.P.1229230 / D.P.1229231 (R12) RESTRICTION ON THE USE OF LAND D.P.1229230 / D.P.1229231 (R21) RESTRICTION ON THE USE OF LAND D.P.1229230 / D.P.1229231 'C' BENEFIT BY EASEMENT TO DRAIN WATER 2 WIDE (E1) 'E' BENEFIT BY EASEMENT FOR ACCESS & MAINTENANCE 0.9 WIDE

1:200





.... ....

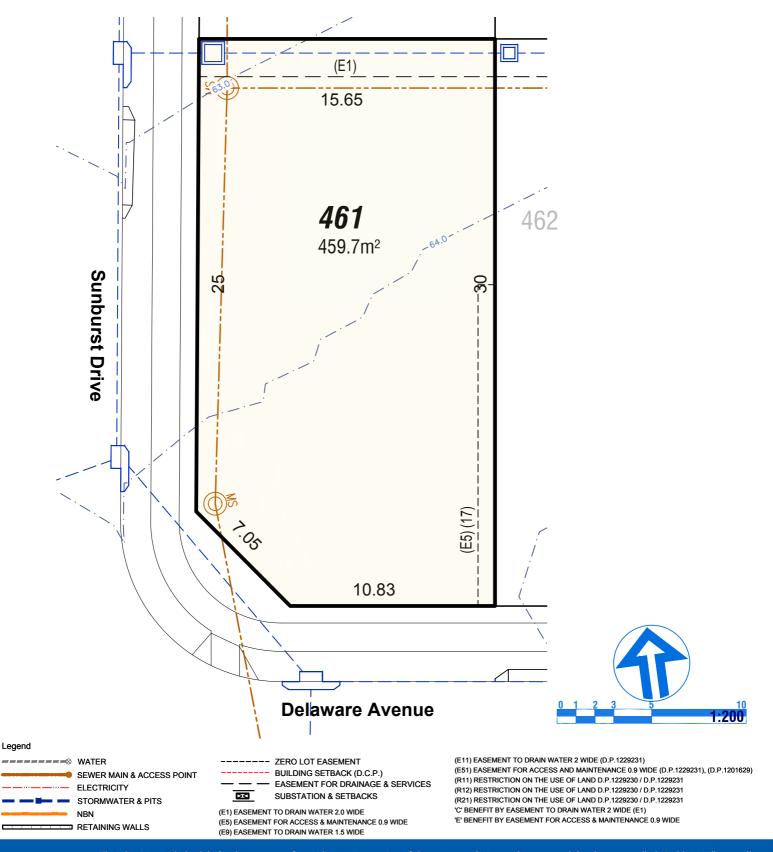




Legend



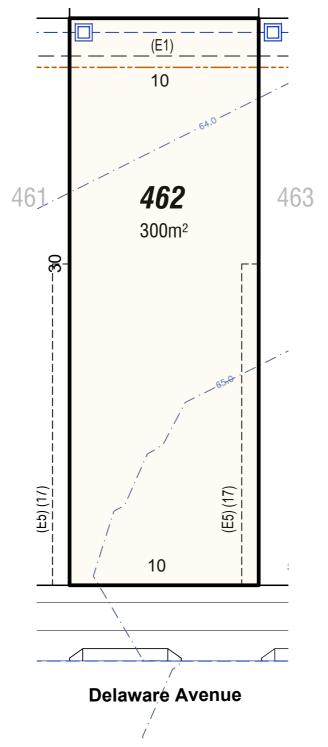
.... ....







Cnr of Cadda Ridge Drive & O'Connell Lane, Caddens caddenshill.com.au/1800 833 822









ZERO LOT EASEMENT BUILDING SETBACK (D.C.P.) **EASEMENT FOR DRAINAGE & SERVICES** 23 SUBSTATION & SETBACKS

(E1) EASEMENT TO DRAIN WATER 2.0 WIDE (E5) EASEMENT FOR ACCESS & MAINTENANCE 0.9 WIDE (E9) EASEMENT TO DRAIN WATER 1.5 WIDE

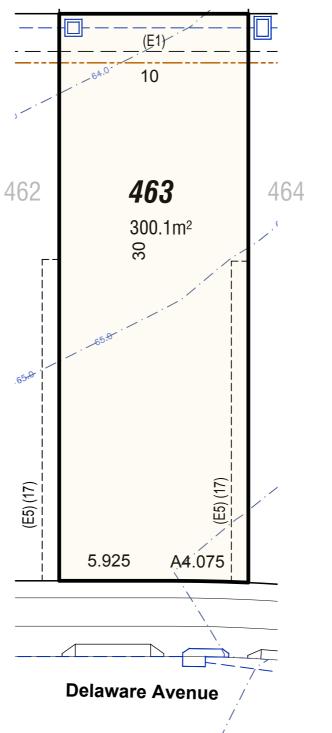
(E11) EASEMENT TO DRAIN WATER 2 WIDE (D.P.1229231) (E51) EASEMENT FOR ACCESS AND MAINTENANCE 0.9 WIDE (D.P.1229231), (D.P.1201629) (R11) RESTRICTION ON THE USE OF LAND D.P.1229230 / D.P.1229231 (R12) RESTRICTION ON THE USE OF LAND D.P.1229230 / D.P.1229231

(R21) RESTRICTION ON THE USE OF LAND D.P.1229230 / D.P.1229231 'C' BENEFIT BY EASEMENT TO DRAIN WATER 2 WIDE (E1)





.............





## Legend



----- ZERO LOT EASEMENT
----- BUILDING SETBACK (D.C.P.)
---- EASEMENT FOR DRAINAGE & SERVICES

SUBSTATION & SETBACKS

(E1) EASEMENT TO DRAIN WATER 2.0 WIDE (E5) EASEMENT FOR ACCESS & MAINTENANCE 0.9 WIDE (E9) EASEMENT TO DRAIN WATER 1.5 WIDE (E11) EASEMENT TO DRAIN WATER 2 WIDE (D.P.1229231) (E51) EASEMENT FOR ACCESS AND MAINTENANCE 0.9 WIDE (D.P.1229231), (D.P.1201629)

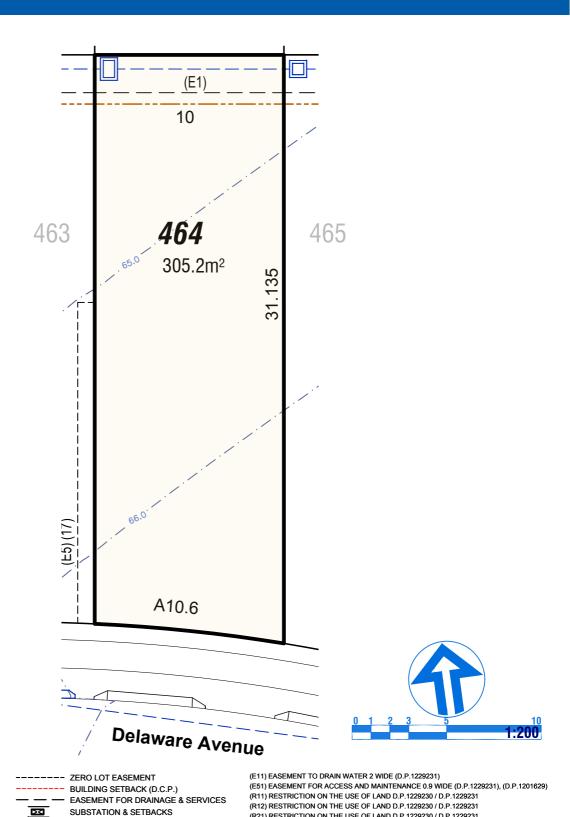
(R11) RESTRICTION ON THE USE OF LAND D.P.1229230 / D.P.1229231 (R12) RESTRICTION ON THE USE OF LAND D.P.1229230 / D.P.1229231

(R12) RESTRICTION ON THE USE OF LAND D.P.1229230 / D.P.1229231 (R21) RESTRICTION ON THE USE OF LAND D.P.1229230 / D.P.1229231 'C' BENEFIT BY EASEMENT TO DRAIN WATER 2 WIDE (E1)

'E' BENEFIT BY EASEMENT FOR ACCESS & MAINTENANCE 0.9 WIDE







(R21) RESTRICTION ON THE USE OF LAND D.P.1229230 / D.P.1229231 'C' BENEFIT BY EASEMENT TO DRAIN WATER 2 WIDE (E1)



Legend

■ WATER

NBN

ELECTRICITY

STORMWATER & PITS

SEWER MAIN & ACCESS POINT

This plan is provided solely for the purpose of providing an impression of the concept relating to the proposed development called 'Caddens Hill', as well as the approximate location of existing and proposed third party facilities, services or destinations, and is not intended to be used for any other purpose. Legacy Group does not make any representation or give any warranty in relation to the future development of the site, the staging of any future development or the current or future location or existence of any facilities, services or destinations. The plan is based on the present intention of, and information available to, Legacy Group and the current known requirements of relevant authorities at the time of creation of the plan and details may change due to future circumstances. Any indications of distance or size are approximate and for indicative purposes only, and are not to scale. The plan and any matters shown on or inferred from it do not give rise to a legally binding obligation on or representation or warranty by Legacy Group. Legacy Group accepts no liability for any loss or damage arising as a result of any reliance on this plan or its contents.

SUBSTATION & SETBACKS

(E5) EASEMENT FOR ACCESS & MAINTENANCE 0.9 WIDE

(E1) EASEMENT TO DRAIN WATER 2.0 WIDE

(E9) EASEMENT TO DRAIN WATER 1.5 WIDE







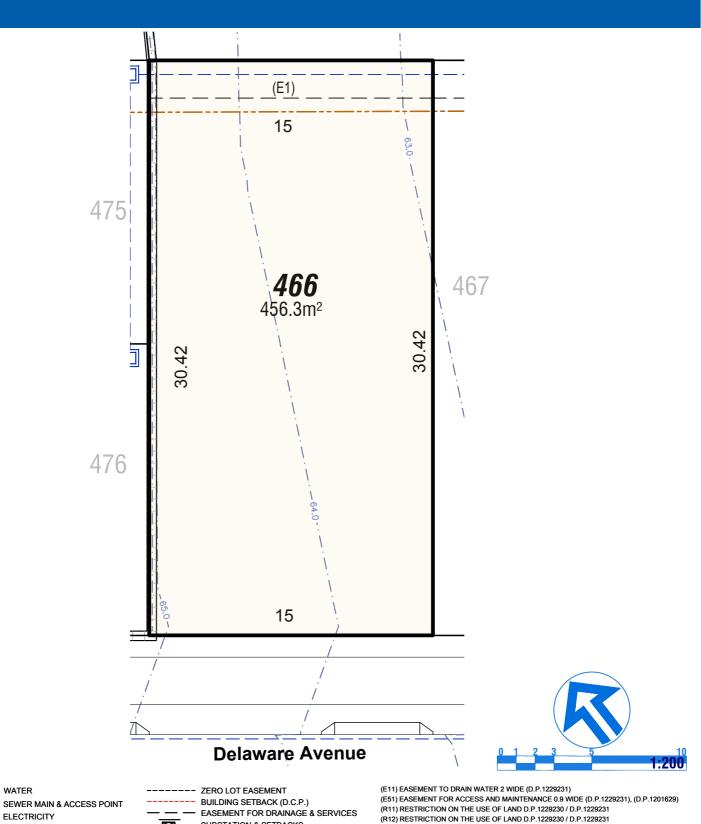
■ WATER

NBN

Legend



Cnr of Cadda Ridge Drive & O'Connell Lane, Caddens caddenshill.com.au/1800 833 822





Legend

==⊗ WATER

NBN

STORMWATER & PITS

■ RETAINING WALLS

23

SUBSTATION & SETBACKS

(E5) EASEMENT FOR ACCESS & MAINTENANCE 0.9 WIDE

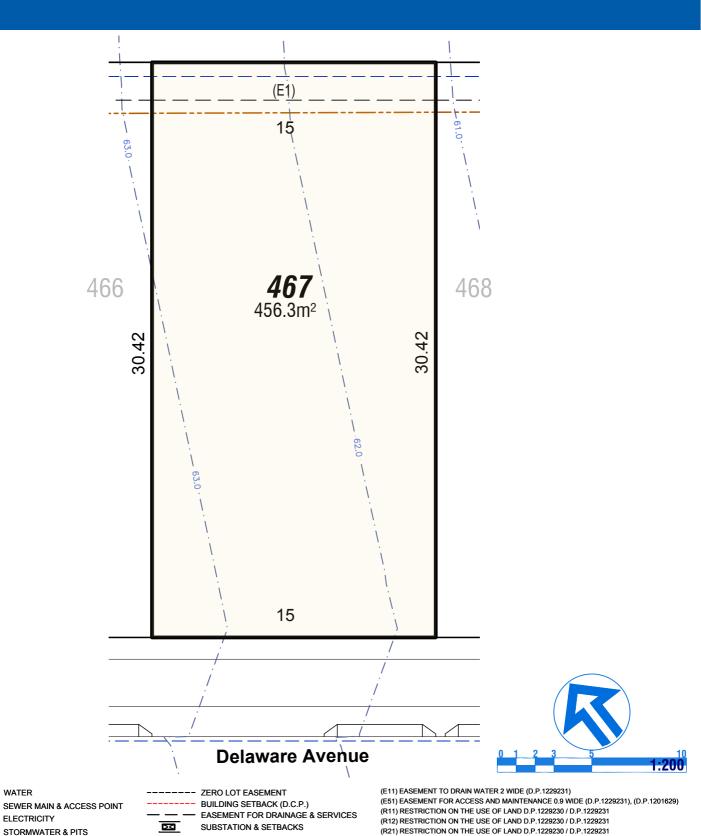
(E1) EASEMENT TO DRAIN WATER 2.0 WIDE

(E9) EASEMENT TO DRAIN WATER 1.5 WIDE

This plan is provided solely for the purpose of providing an impression of the concept relating to the proposed development called 'Caddens Hill', as well as the approximate location of existing and proposed third party facilities, services or destinations, and is not intended to be used for any other purpose. Legacy Group does not make any representation or give any warranty in relation to the future development of the site, the staging of any future development or the current or future location or existence of any facilities, services or destinations. The plan is based on the present intention of, and information available to, Legacy Group and the current known requirements of relevant authorities at the time of creation of the plan and details may change due to future circumstances. Any indications of distance or size are approximate and for indicative purposes only, and are not to scale. The plan and any matters shown on or inferred from it do not give rise to a legally binding obligation on or representation or warranty by Legacy Group. Legacy Group accepts no liability for any loss or damage arising as a result of any reliance on this plan or its contents.

(R21) RESTRICTION ON THE USE OF LAND D.P.1229230 / D.P.1229231 'C' BENEFIT BY EASEMENT TO DRAIN WATER 2 WIDE (E1)







■ WATER

NBN

■ RETAINING WALLS

Legend

This plan is provided solely for the purpose of providing an impression of the concept relating to the proposed development called 'Caddens Hill', as well as the approximate location of existing and proposed third party facilities, services or destinations, and is not intended to be used for any other purpose. Legacy Group does not make any representation or give any warranty in relation to the future development of the site, the staging of any future development or the current or future location or existence of any facilities, services or destinations. The plan is based on the present intention of, and information available to, Legacy Group and the current known requirements of relevant authorities at the time of creation of the plan and details may change due to future circumstances. Any indications of distance or size are approximate and for indicative purposes only, and are not to scale. The plan and any matters shown on or inferred from it do not give rise to a legally binding obligation on or representation or warranty by Legacy Group. Legacy Group accepts no liability for any loss or damage arising as a result of any reliance on this plan or its contents.

(E1) EASEMENT TO DRAIN WATER 2.0 WIDE

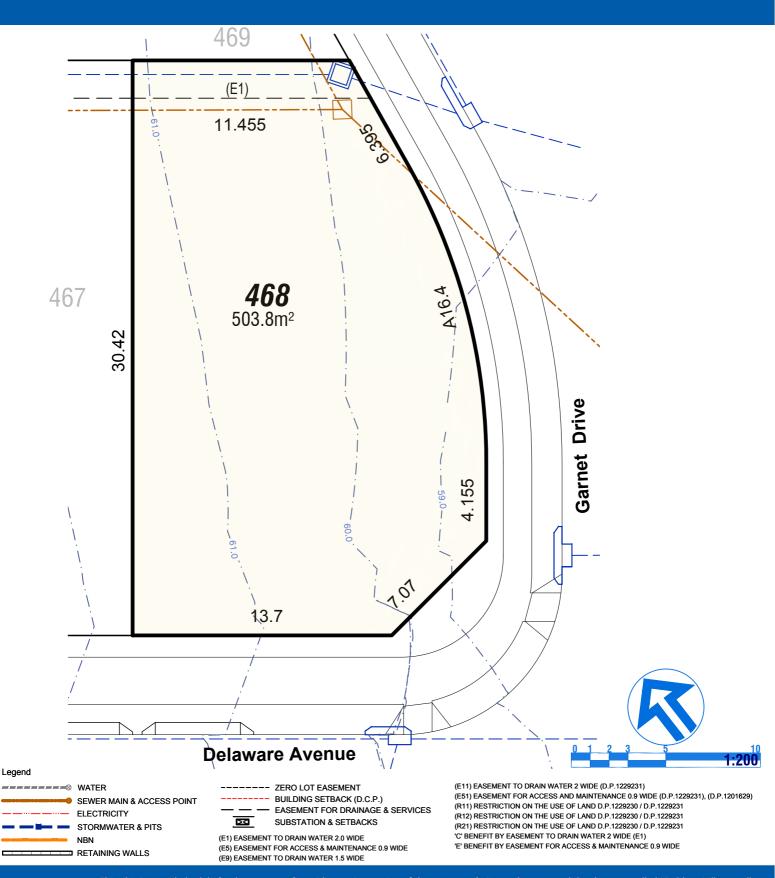
(E9) EASEMENT TO DRAIN WATER 1.5 WIDE

(E5) EASEMENT FOR ACCESS & MAINTENANCE 0.9 WIDE

'C' BENEFIT BY EASEMENT TO DRAIN WATER 2 WIDE (E1)



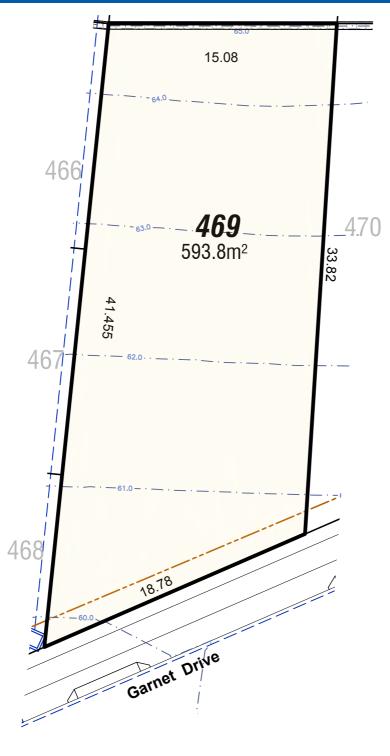
caddenshill.com.au/1800 833 822







caddenshill.com.au/1800 833 822







■ WATER SEWER MAIN & ACCESS POINT ELECTRICITY STORMWATER & PITS NBN ■ RETAINING WALLS

ZERO LOT EASEMENT BUILDING SETBACK (D.C.P.) **EASEMENT FOR DRAINAGE & SERVICES** 

23

(E1) EASEMENT TO DRAIN WATER 2.0 WIDE (E5) EASEMENT FOR ACCESS & MAINTENANCE 0.9 WIDE

(E9) EASEMENT TO DRAIN WATER 1.5 WIDE

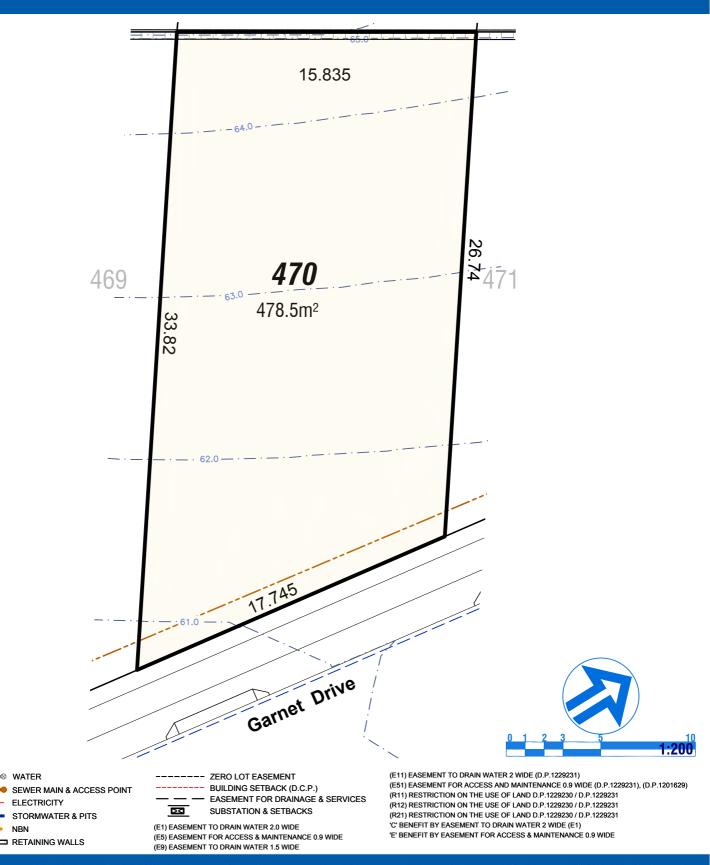
SUBSTATION & SETBACKS

(E11) EASEMENT TO DRAIN WATER 2 WIDE (D.P.1229231) (E51) EASEMENT FOR ACCESS AND MAINTENANCE 0.9 WIDE (D.P.1229231), (D.P.1201629) (R11) RESTRICTION ON THE USE OF LAND D.P.1229230 / D.P.1229231

(R12) RESTRICTION ON THE USE OF LAND D.P.1229230 / D.P.1229231 (R21) RESTRICTION ON THE USE OF LAND D.P.1229230 / D.P.1229231 'C' BENEFIT BY EASEMENT TO DRAIN WATER 2 WIDE (E1)









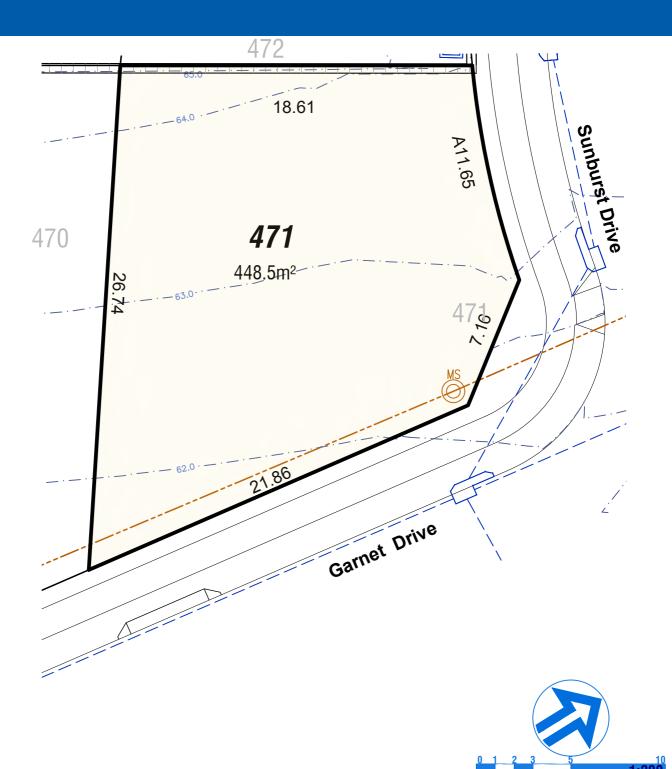
==⊗ WATER

NBN

Legend









■ WATER SEWER MAIN & ACCESS POINT ELECTRICITY STORMWATER & PITS NBN ■ RETAINING WALLS

ZERO LOT EASEMENT BUILDING SETBACK (D.C.P.) **EASEMENT FOR DRAINAGE & SERVICES** 23 SUBSTATION & SETBACKS

(E1) EASEMENT TO DRAIN WATER 2.0 WIDE (E5) EASEMENT FOR ACCESS & MAINTENANCE 0.9 WIDE (E9) EASEMENT TO DRAIN WATER 1.5 WIDE

(E11) EASEMENT TO DRAIN WATER 2 WIDE (D.P.1229231)

(E51) EASEMENT FOR ACCESS AND MAINTENANCE 0.9 WIDE (D.P.1229231), (D.P.1201629)

(R11) RESTRICTION ON THE USE OF LAND D.P.1229230 / D.P.1229231

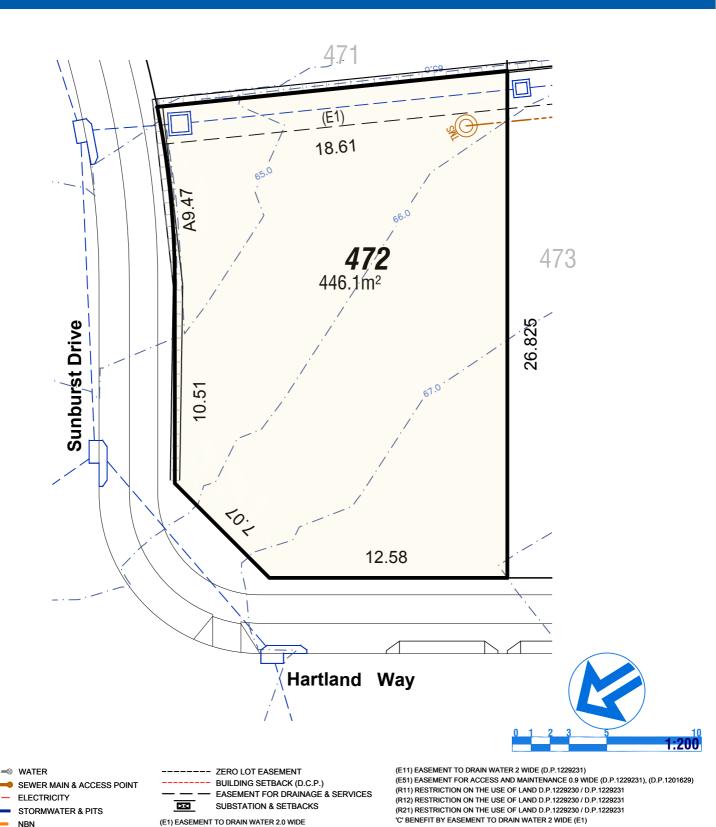
(R12) RESTRICTION ON THE USE OF LAND D.P.1229230 / D.P.1229231 (R21) RESTRICTION ON THE USE OF LAND D.P.1229230 / D.P.1229231

'C' BENEFIT BY EASEMENT TO DRAIN WATER 2 WIDE (E1)





\*\*\*\*\*





■ RETAINING WALLS

Legend

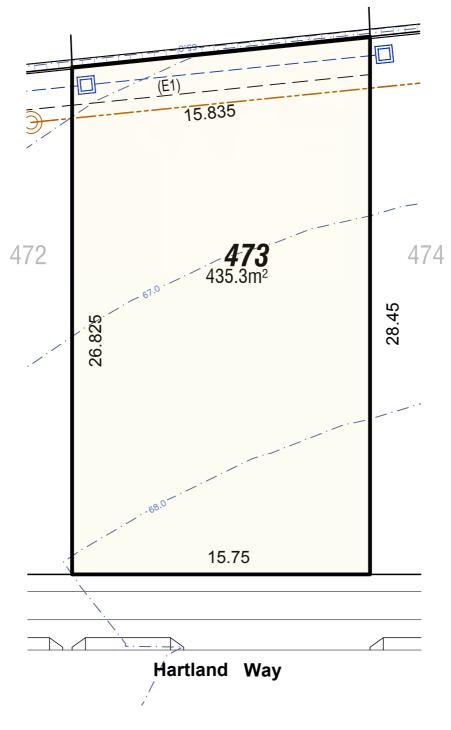
This plan is provided solely for the purpose of providing an impression of the concept relating to the proposed development called 'Caddens Hill', as well as the approximate location of existing and proposed third party facilities, services or destinations, and is not intended to be used for any other purpose. Legacy Group does not make any representation or give any warranty in relation to the future development of the site, the staging of any future development or the current or future location or existence of any facilities, services or destinations. The plan is based on the present intention of, and information available to, Legacy Group and the current known requirements of relevant authorities at the time of creation of the plan and details may change due to future circumstances. Any indications of distance or size are approximate and for indicative purposes only, and are not to scale. The plan and any matters shown on or inferred from it do not give rise to a legally binding obligation on or representation or warranty by Legacy Group. Legacy Group accepts no liability for any loss or damage arising as a result of any reliance on this plan or its contents.

(E5) EASEMENT FOR ACCESS & MAINTENANCE 0.9 WIDE

(E9) EASEMENT TO DRAIN WATER 1.5 WIDE



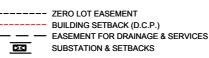
.... ....











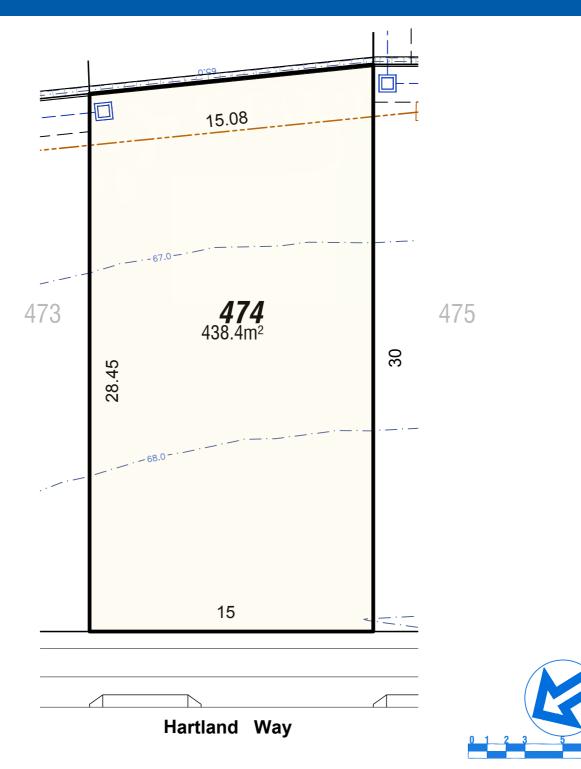
(E1) EASEMENT TO DRAIN WATER 2.0 WIDE (E5) EASEMENT FOR ACCESS & MAINTENANCE 0.9 WIDE (E9) EASEMENT TO DRAIN WATER 1.5 WIDE (E11) EASEMENT TO DRAIN WATER 2 WIDE (D.P.1229231)
(E51) EASEMENT FOR ACCESS AND MAINTENANCE 0.9 WIDE (D.P.1229231), (D.P.1201629)
(R11) RESTRICTION ON THE USE OF LAND D.P.1229230 / D.P.1229231
(R12) RESTRICTION ON THE USE OF LAND D.P.1229230 / D.P.1229231
(R21) RESTRICTION ON THE USE OF LAND D.P.1229230 / D.P.1229231
'C' BENEFIT BY EASEMENT TO DRAIN WATER 2 WIDE (E1)

'E' BENEFIT BY EASEMENT FOR ACCESS & MAINTENANCE 0.9 WIDE





Cnr of Cadda Ridge Drive & O'Connell Lane, Caddens caddenshill.com.au/1800 833 822





===⊗ WATER SEWER MAIN & ACCESS POINT ELECTRICITY STORMWATER & PITS

> NBN ☐ RETAINING WALLS

ZERO LOT EASEMENT BUILDING SETBACK (D.C.P.) **EASEMENT FOR DRAINAGE & SERVICES** 

(E9) EASEMENT TO DRAIN WATER 1.5 WIDE

22 SUBSTATION & SETBACKS (E1) EASEMENT TO DRAIN WATER 2.0 WIDE (E5) EASEMENT FOR ACCESS & MAINTENANCE 0.9 WIDE (E11) EASEMENT TO DRAIN WATER 2 WIDE (D.P.1229231)

(E51) EASEMENT FOR ACCESS AND MAINTENANCE 0.9 WIDE (D.P.1229231), (D.P.1201629)

(R11) RESTRICTION ON THE USE OF LAND D.P.1229230 / D.P.1229231 (R12) RESTRICTION ON THE USE OF LAND D.P.1229230 / D.P.1229231

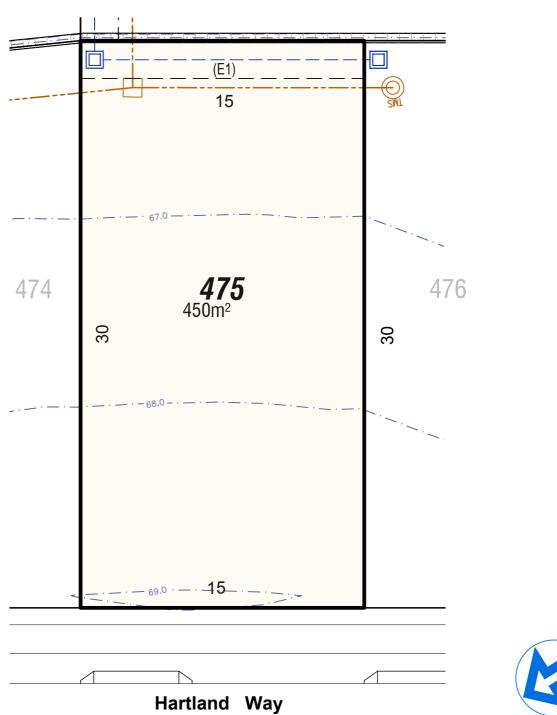
(R21) RESTRICTION ON THE USE OF LAND D.P.1229230 / D.P.1229231

'C' BENEFIT BY EASEMENT TO DRAIN WATER 2 WIDE (E1)





Cnr of Cadda Ridge Drive & O'Connell Lane, Caddens caddenshill.com.au/1800 833 822







ZERO LOT EASEMENT BUILDING SETBACK (D.C.P.) **EASEMENT FOR DRAINAGE & SERVICES** 22 SUBSTATION & SETBACKS

(E1) EASEMENT TO DRAIN WATER 2.0 WIDE (E5) EASEMENT FOR ACCESS & MAINTENANCE 0.9 WIDE (E9) EASEMENT TO DRAIN WATER 1.5 WIDE

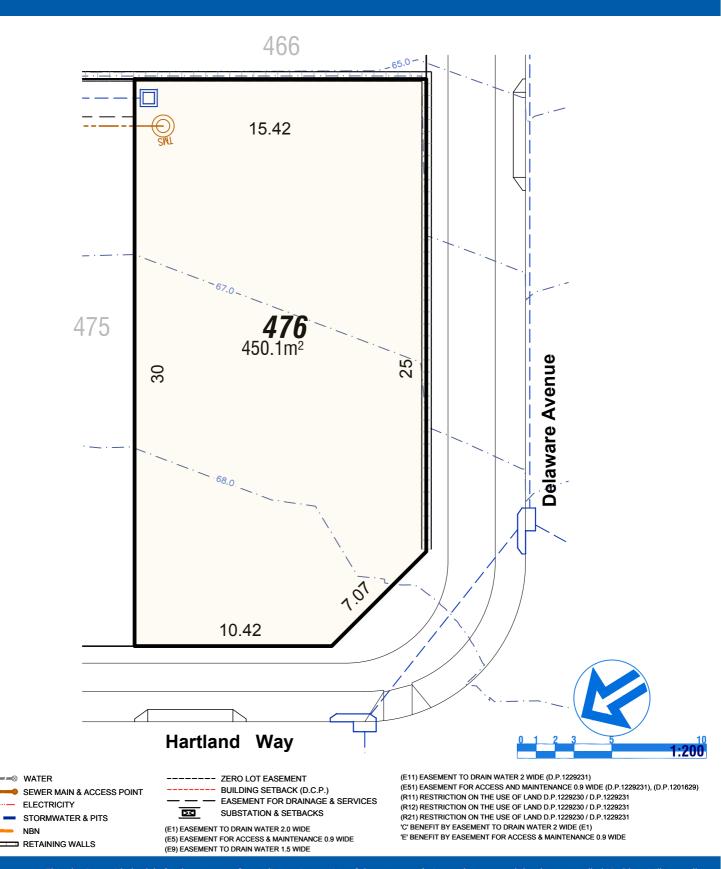
(E11) EASEMENT TO DRAIN WATER 2 WIDE (D.P.1229231) (E51) EASEMENT FOR ACCESS AND MAINTENANCE 0.9 WIDE (D.P.1229231), (D.P.1201629) (R11) RESTRICTION ON THE USE OF LAND D.P.1229230 / D.P.1229231 (R12) RESTRICTION ON THE USE OF LAND D.P.1229230 / D.P.1229231 (R21) RESTRICTION ON THE USE OF LAND D.P.1229230 / D.P.1229231 'C' BENEFIT BY EASEMENT TO DRAIN WATER 2 WIDE (E1)

'E' BENEFIT BY EASEMENT FOR ACCESS & MAINTENANCE 0.9 WIDE





....

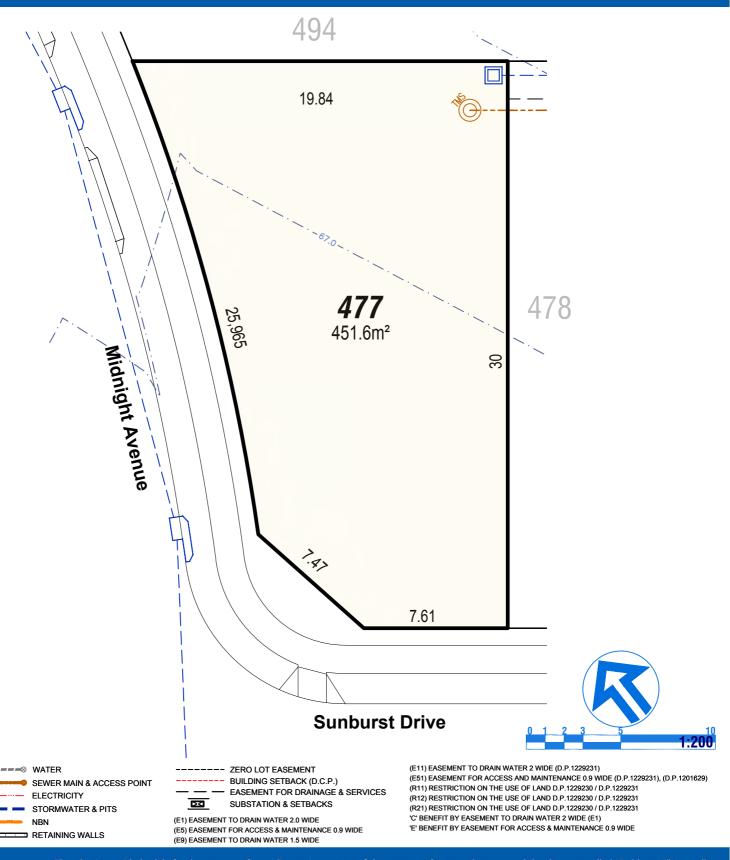




Legend



.... ....

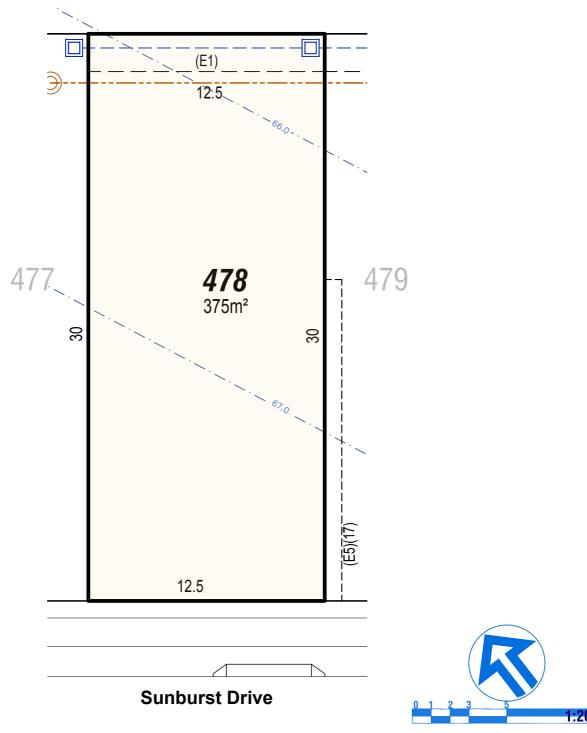




Legend

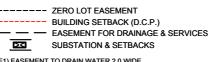


Cnr of Cadda Ridge Drive & O'Connell Lane, Caddens caddenshill.com.au/1800 833 822










(E1) EASEMENT TO DRAIN WATER 2.0 WIDE (E5) EASEMENT FOR ACCESS & MAINTENANCE 0.9 WIDE (E9) EASEMENT TO DRAIN WATER 1.5 WIDE

(E11) EASEMENT TO DRAIN WATER 2 WIDE (D.P.1229231) (E51) EASEMENT FOR ACCESS AND MAINTENANCE 0.9 WIDE (D.P.1229231), (D.P.1201629) (R11) RESTRICTION ON THE USE OF LAND D.P.1229230 / D.P.1229231 (R12) RESTRICTION ON THE USE OF LAND D.P.1229230 / D.P.1229231 (R21) RESTRICTION ON THE USE OF LAND D.P.1229230 / D.P.1229231

'C' BENEFIT BY EASEMENT TO DRAIN WATER 2 WIDE (E1) 'E' BENEFIT BY EASEMENT FOR ACCESS & MAINTENANCE 0.9 WIDE










■■◎ WATER

NBN

ELECTRICITY

Legend







■ WATER

NBN

■ RETAINING WALLS

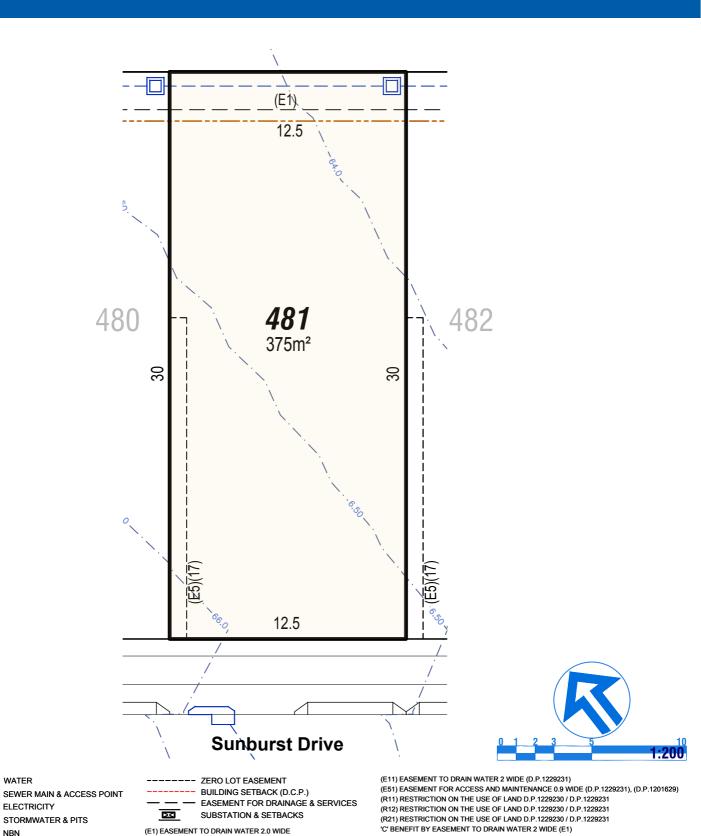
Legend

This plan is provided solely for the purpose of providing an impression of the concept relating to the proposed development called 'Caddens Hill', as well as the approximate location of existing and proposed third party facilities, services or destinations, and is not intended to be used for any other purpose. Legacy Group does not make any representation or give any warranty in relation to the future development of the site, the staging of any future development or the current or future location or existence of any facilities, services or destinations. The plan is based on the present intention of, and information available to, Legacy Group and the current known requirements of relevant authorities at the time of creation of the plan and details may change due to future circumstances. Any indications of distance or size are approximate and for indicative purposes only, and are not to scale. The plan and any matters shown on or inferred from it do not give rise to a legally binding obligation on or representation or warranty by Legacy Group. Legacy Group accepts no liability for any loss or damage arising as a result of any reliance on this plan or its contents.

(E5) EASEMENT FOR ACCESS & MAINTENANCE 0.9 WIDE

(E9) EASEMENT TO DRAIN WATER 1.5 WIDE







■ WATER

NBN

■ RETAINING WALLS

Legend

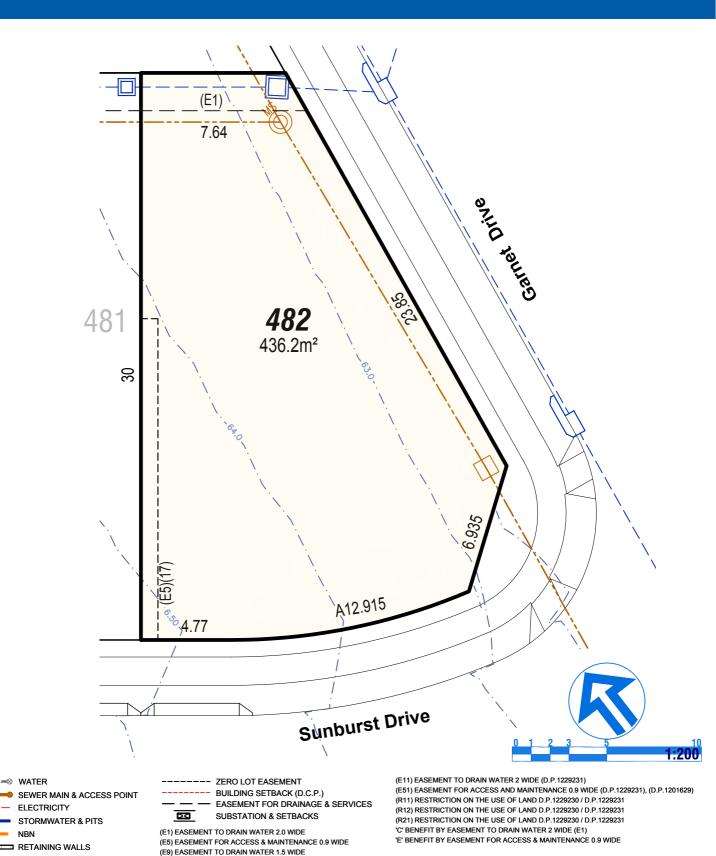
This plan is provided solely for the purpose of providing an impression of the concept relating to the proposed development called 'Caddens Hill', as well as the approximate location of existing and proposed third party facilities, services or destinations, and is not intended to be used for any other purpose. Legacy Group does not make any representation or give any warranty in relation to the future development of the site, the staging of any future development or the current or future location or existence of any facilities, services or destinations. The plan is based on the present intention of, and information available to, Legacy Group and the current known requirements of relevant authorities at the time of creation of the plan and details may change due to future circumstances. Any indications of distance or size are approximate and for indicative purposes only, and are not to scale. The plan and any matters shown on or inferred from it do not give rise to a legally binding obligation on or representation or warranty by Legacy Group. Legacy Group accepts no liability for any loss or damage arising as a result of any reliance on this plan or its contents.

(E5) EASEMENT FOR ACCESS & MAINTENANCE 0.9 WIDE

(E9) EASEMENT TO DRAIN WATER 1.5 WIDE



Cnr of Cadda Ridge Drive & O'Connell Lane, Caddens caddenshill.com.au/1800 833 822



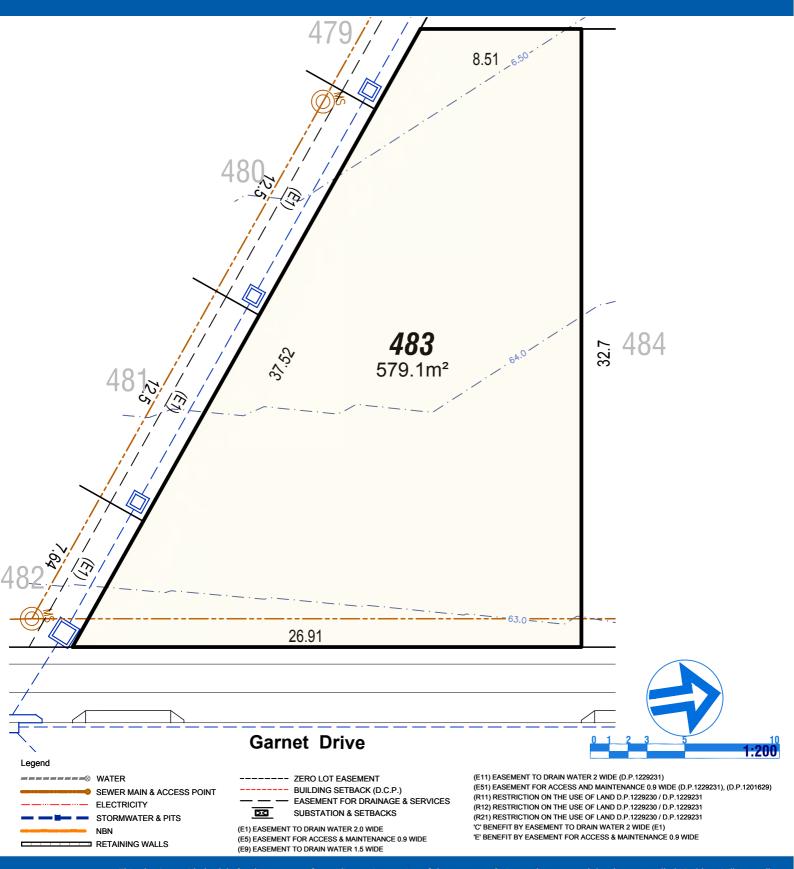


NBN

Legend



....








caddenshill.com.au/1800 833 822





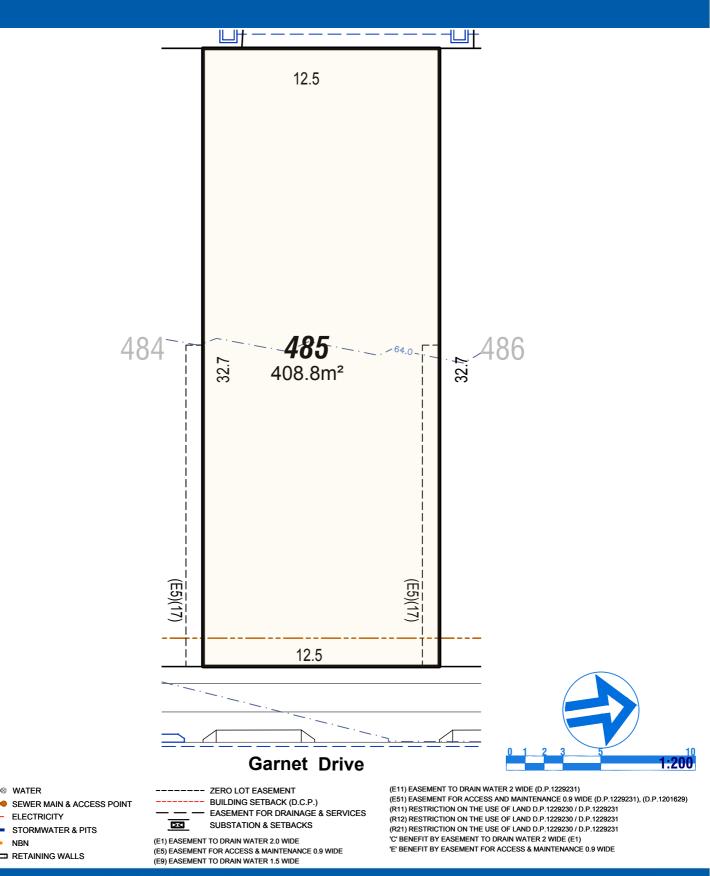


Legend

Caddens Hill



caddenshill.com.au/1800 833 822





===⊗ WATER

NBN

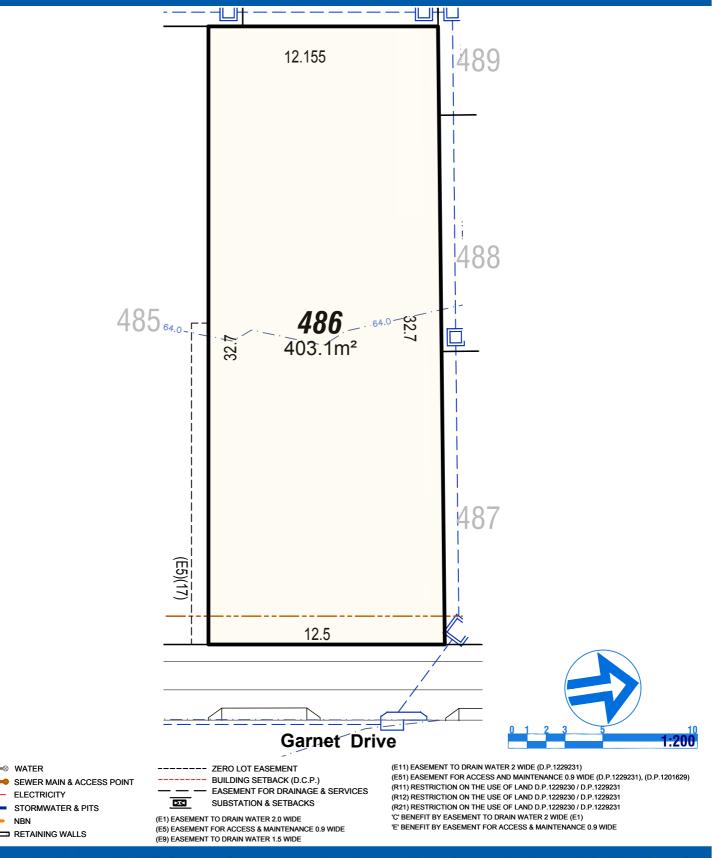
ELECTRICITY

Legend



Caddens Hill

Cnr of Cadda Ridge Drive & O'Connell Lane, Caddens caddenshill.com.au/1800 833 822





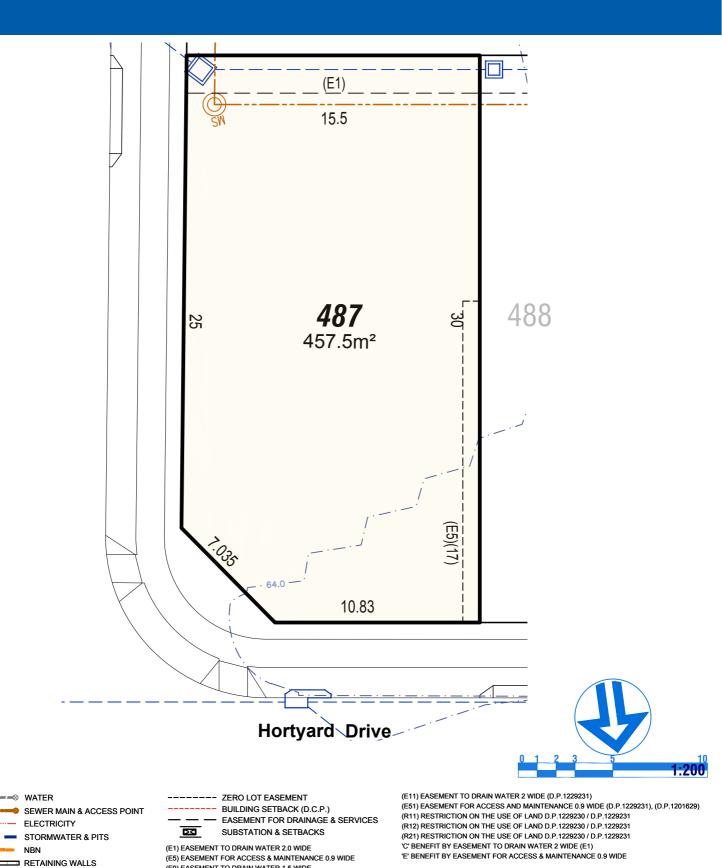
===⊗ WATER

NBN

ELECTRICITY

Legend







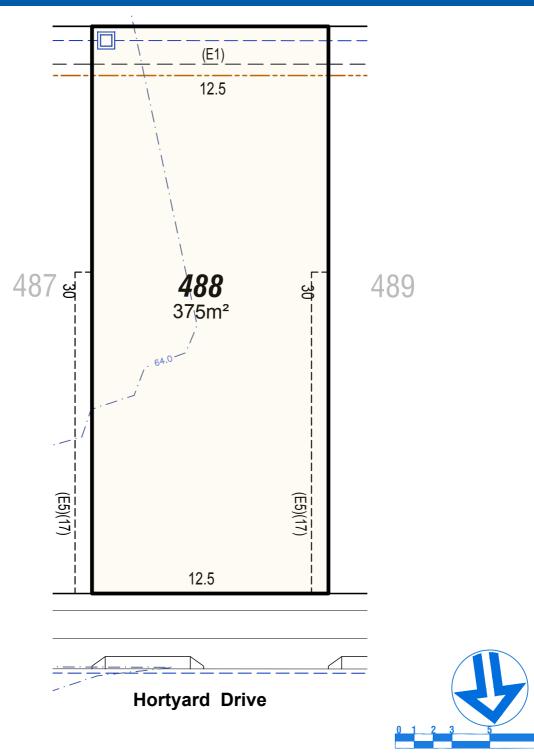
Legend

This plan is provided solely for the purpose of providing an impression of the concept relating to the proposed development called 'Caddens Hill', as well as the approximate location of existing and proposed third party facilities, services or destinations, and is not intended to be used for any other purpose. Legacy Group does not make any representation or give any warranty in relation to the future development of the site, the staging of any future development or the current or future location or existence of any facilities, services or destinations. The plan is based on the present intention of, and information available to, Legacy Group and the current known requirements of relevant authorities at the time of creation of the plan and details may change due to future circumstances. Any indications of distance or size are approximate and for indicative purposes only, and are not to scale. The plan and any matters shown on or inferred from it do not give rise to a legally binding obligation on or representation or warranty by Legacy Group. Legacy Group accepts no liability for any loss or damage arising as a result of any reliance on this plan or its contents.

(E9) EASEMENT TO DRAIN WATER 1.5 WIDE



...........







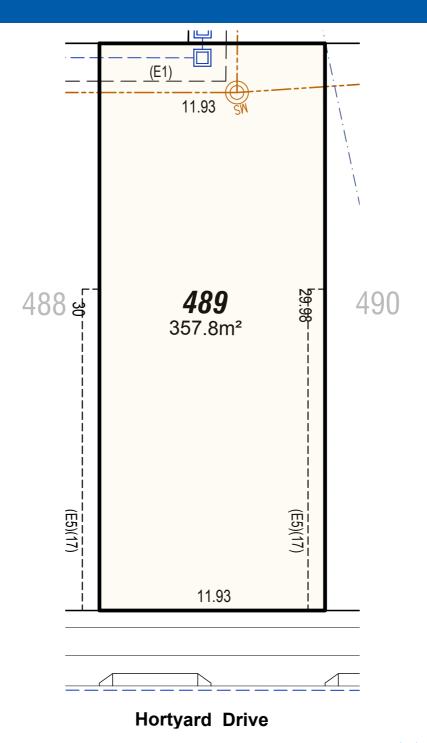
ZERO LOT EASEMENT
BUILDING SETBACK (D.C.P.)
SASEMENT FOR DRAINAGE & SERVICES
SUBSTATION & SETBACKS

(E1) EASEMENT TO DRAIN WATER 2.0 WIDE (E5) EASEMENT FOR ACCESS & MAINTENANCE 0.9 WIDE (E9) EASEMENT TO DRAIN WATER 1.5 WIDE (E11) EASEMENT TO DRAIN WATER 2 WIDE (D.P.1229231)
(E51) EASEMENT FOR ACCESS AND MAINTENANCE 0.9 WIDE (D.P.1229231), (D.P.1201629)
(R11) RESTRICTION ON THE USE OF LAND D.P.1229230 / D.P.1229231
(R12) RESTRICTION ON THE USE OF LAND D.P.1229230 / D.P.1229231
(R21) RESTRICTION ON THE USE OF LAND D.P.1229230 / D.P.1229231
'C' BENEFIT BY EASEMENT TO DRAIN WATER 2 WIDE (E1)











Caddens Hill

ZERO LOT EASEMENT BUILDING SETBACK (D.C.P.) **EASEMENT FOR DRAINAGE & SERVICES** 23 SUBSTATION & SETBACKS

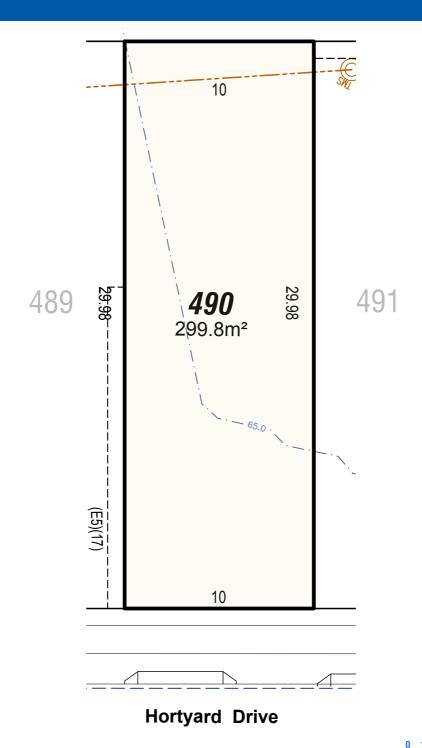
(E1) EASEMENT TO DRAIN WATER 2.0 WIDE (E5) EASEMENT FOR ACCESS & MAINTENANCE 0.9 WIDE (E9) EASEMENT TO DRAIN WATER 1.5 WIDE

(E11) EASEMENT TO DRAIN WATER 2 WIDE (D.P.1229231) (E51) EASEMENT FOR ACCESS AND MAINTENANCE 0.9 WIDE (D.P.1229231), (D.P.1201629) (R11) RESTRICTION ON THE USE OF LAND D.P.1229230 / D.P.1229231 (R12) RESTRICTION ON THE USE OF LAND D.P.1229230 / D.P.1229231 (R21) RESTRICTION ON THE USE OF LAND D.P.1229230 / D.P.1229231 'C' BENEFIT BY EASEMENT TO DRAIN WATER 2 WIDE (E1)



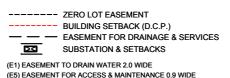








Caddens Hill



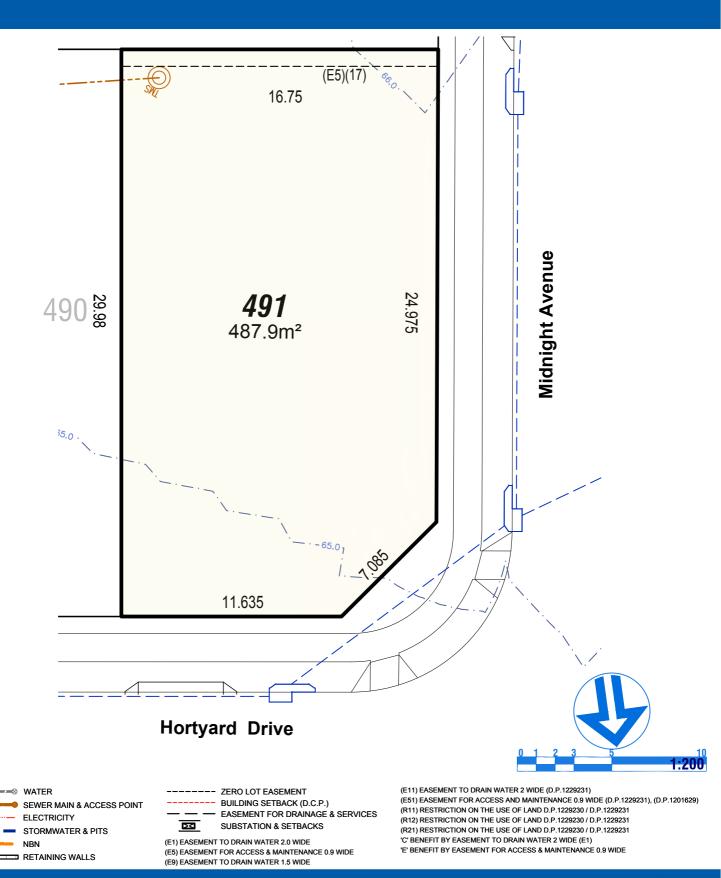
(E9) EASEMENT TO DRAIN WATER 1.5 WIDE

(E11) EASEMENT TO DRAIN WATER 2 WIDE (D.P.1229231) (E51) EASEMENT FOR ACCESS AND MAINTENANCE 0.9 WIDE (D.P.1229231), (D.P.1201629) (R11) RESTRICTION ON THE USE OF LAND D.P.1229230 / D.P.1229231 (R12) RESTRICTION ON THE USE OF LAND D.P.1229230 / D.P.1229231 (R21) RESTRICTION ON THE USE OF LAND D.P.1229230 / D.P.1229231 'C' BENEFIT BY EASEMENT TO DRAIN WATER 2 WIDE (E1)





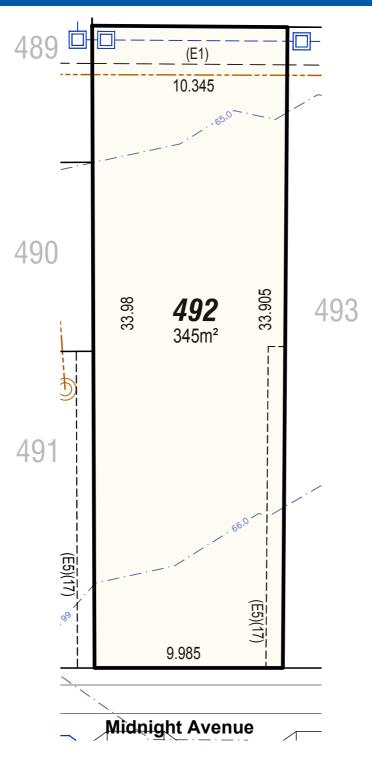
caddenshill.com.au/1800 833 822

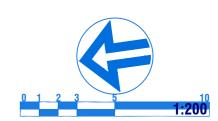




Legend







## Legend



ZERO LOT EASEMENT BUILDING SETBACK (D.C.P.)

**EASEMENT FOR DRAINAGE & SERVICES** 23 SUBSTATION & SETBACKS

(E1) EASEMENT TO DRAIN WATER 2.0 WIDE

(E5) EASEMENT FOR ACCESS & MAINTENANCE 0.9 WIDE (E9) EASEMENT TO DRAIN WATER 1.5 WIDE

(E11) EASEMENT TO DRAIN WATER 2 WIDE (D.P.1229231)

(E51) EASEMENT FOR ACCESS AND MAINTENANCE 0.9 WIDE (D.P.1229231), (D.P.1201629)

(R11) RESTRICTION ON THE USE OF LAND D.P.1229230 / D.P.1229231

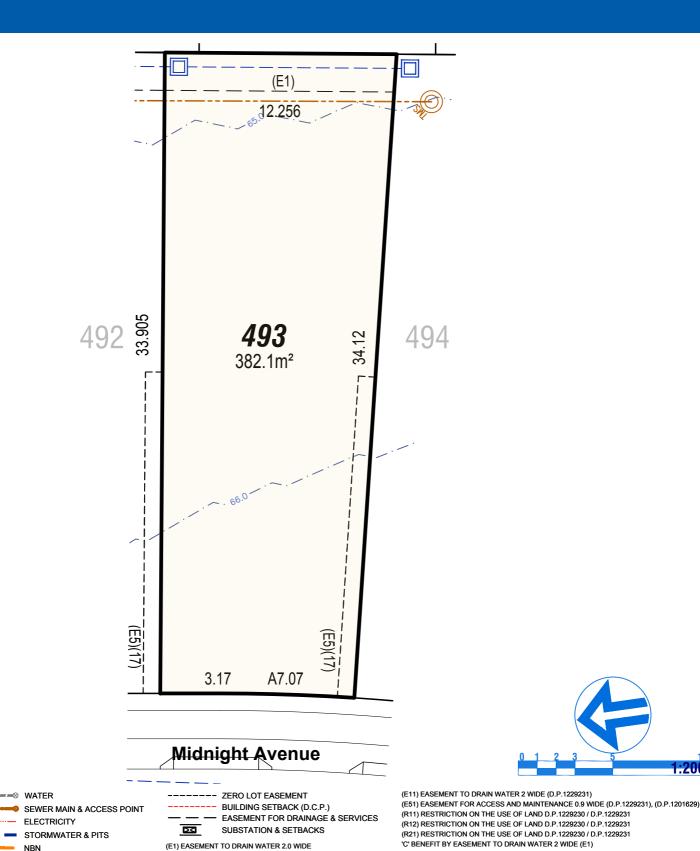
(R12) RESTRICTION ON THE USE OF LAND D.P.1229230 / D.P.1229231

(R21) RESTRICTION ON THE USE OF LAND D.P.1229230 / D.P.1229231

'C' BENEFIT BY EASEMENT TO DRAIN WATER 2 WIDE (E1)









NBN

■ RETAINING WALLS

Legend

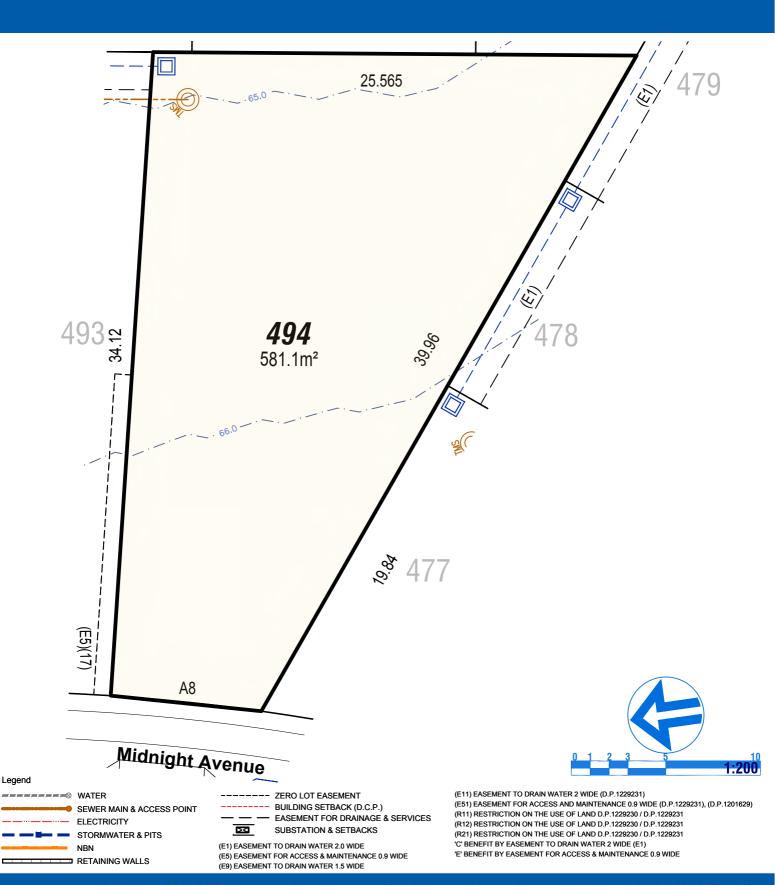
This plan is provided solely for the purpose of providing an impression of the concept relating to the proposed development called 'Caddens Hill', as well as the approximate location of existing and proposed third party facilities, services or destinations, and is not intended to be used for any other purpose. Legacy Group does not make any representation or give any warranty in relation to the future development of the site, the staging of any future development or the current or future location or existence of any facilities, services or destinations. The plan is based on the present intention of, and information available to, Legacy Group and the current known requirements of relevant authorities at the time of creation of the plan and details may change due to future circumstances. Any indications of distance or size are approximate and for indicative purposes only, and are not to scale. The plan and any matters shown on or inferred from it do not give rise to a legally binding obligation on or representation or warranty by Legacy Group. Legacy Group accepts no liability for any loss or damage arising as a result of any reliance on this plan or its contents.

(E5) EASEMENT FOR ACCESS & MAINTENANCE 0.9 WIDE

(E9) EASEMENT TO DRAIN WATER 1.5 WIDE





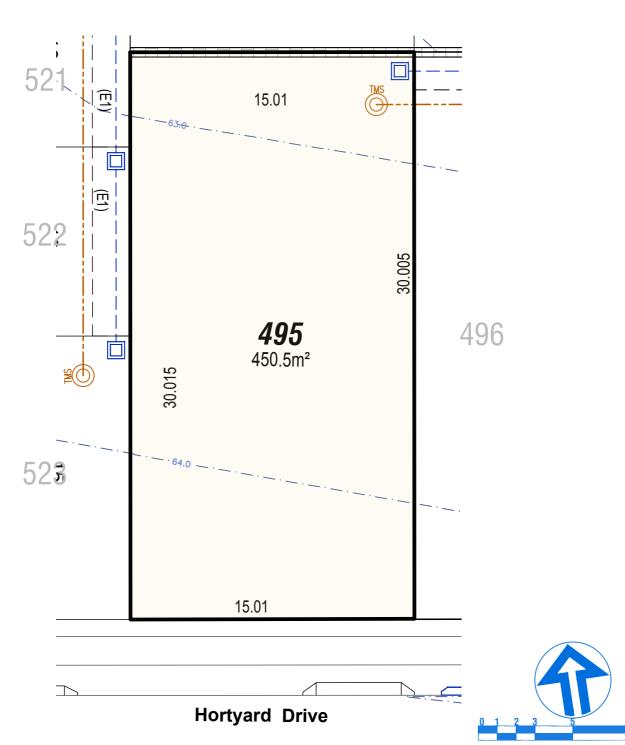


Caddens Hill













ZERO LOT EASEMENT BUILDING SETBACK (D.C.P.) **EASEMENT FOR DRAINAGE & SERVICES** 23 SUBSTATION & SETBACKS

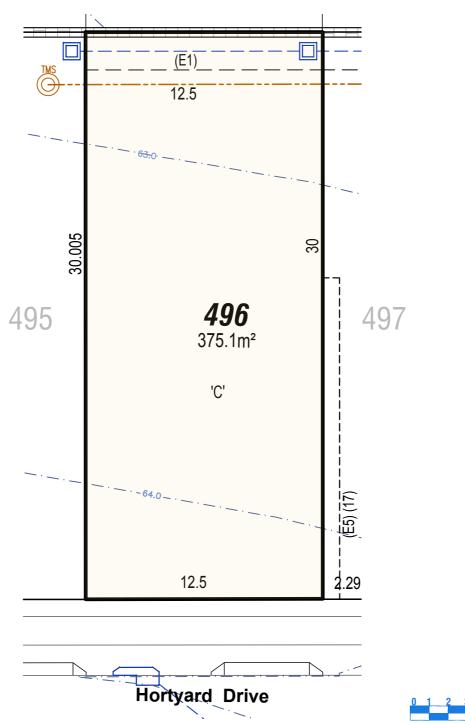
(E1) EASEMENT TO DRAIN WATER 2.0 WIDE (E5) EASEMENT FOR ACCESS & MAINTENANCE 0.9 WIDE (E9) EASEMENT TO DRAIN WATER 1.5 WIDE

(E11) EASEMENT TO DRAIN WATER 2 WIDE (D.P.1229231) (E51) EASEMENT FOR ACCESS AND MAINTENANCE 0.9 WIDE (D.P.1229231), (D.P.1201629) (R11) RESTRICTION ON THE USE OF LAND D.P.1229230 / D.P.1229231 (R12) RESTRICTION ON THE USE OF LAND D.P.1229230 / D.P.1229231 (R21) RESTRICTION ON THE USE OF LAND D.P.1229230 / D.P.1229231 'C' BENEFIT BY EASEMENT TO DRAIN WATER 2 WIDE (E1)





.....





Legend

SEWER MAIN & ACCESS POINT
ELECTRICITY
STORMWATER & PITS
NBN
RETAINING WALLS

ZERO LOT EASEMENT
BUILDING SETBACK (D.C.P.)
SASEMENT FOR DRAINAGE & SERVICES
SUBSTATION & SETBACKS


(E1) EASEMENT TO DRAIN WATER 2.0 WIDE (E5) EASEMENT FOR ACCESS & MAINTENANCE 0.9 WIDE (E9) EASEMENT TO DRAIN WATER 1.5 WIDE (E11) EASEMENT TO DRAIN WATER 2 WIDE (D.P.1229231)
(E51) EASEMENT FOR ACCESS AND MAINTENANCE 0.9 WIDE (D.P.1229231), (D.P.1201629)
(R11) RESTRICTION ON THE USE OF LAND D.P.1229230 / D.P.1229231
(R12) RESTRICTION ON THE USE OF LAND D.P.1229230 / D.P.1229231
(R21) RESTRICTION ON THE USE OF LAND D.P.1229230 / D.P.1229231

'C' BENEFIT BY EASEMENT TO DRAIN WATER 2 WIDE (E1)
'E' BENEFIT BY EASEMENT FOR ACCESS & MAINTENANCE 0.9 WIDE





.... ....





NBN

■ RETAINING WALLS

Legend

This plan is provided solely for the purpose of providing an impression of the concept relating to the proposed development called 'Caddens Hill', as well as the approximate location of existing and proposed third party facilities, services or destinations, and is not intended to be used for any other purpose. Legacy Group does not make any representation or give any warranty in relation to the future development of the site, the staging of any future development or the current or future location or existence of any facilities, services or destinations. The plan is based on the present intention of, and information available to, Legacy Group and the current known requirements of relevant authorities at the time of creation of the plan and details may change due to future circumstances. Any indications of distance or size are approximate and for indicative purposes only, and are not to scale. The plan and any matters shown on or inferred from it do not give rise to a legally binding obligation on or representation or warranty by Legacy Group. Legacy Group accepts no liability for any loss or damage arising as a result of any reliance on this plan or its contents.

(E1) EASEMENT TO DRAIN WATER 2.0 WIDE

(E9) EASEMENT TO DRAIN WATER 1.5 WIDE

(E5) EASEMENT FOR ACCESS & MAINTENANCE 0.9 WIDE

'C' BENEFIT BY EASEMENT TO DRAIN WATER 2 WIDE (E1)

'E' BENEFIT BY EASEMENT FOR ACCESS & MAINTENANCE 0.9 WIDE