
EDMONDSON PARK





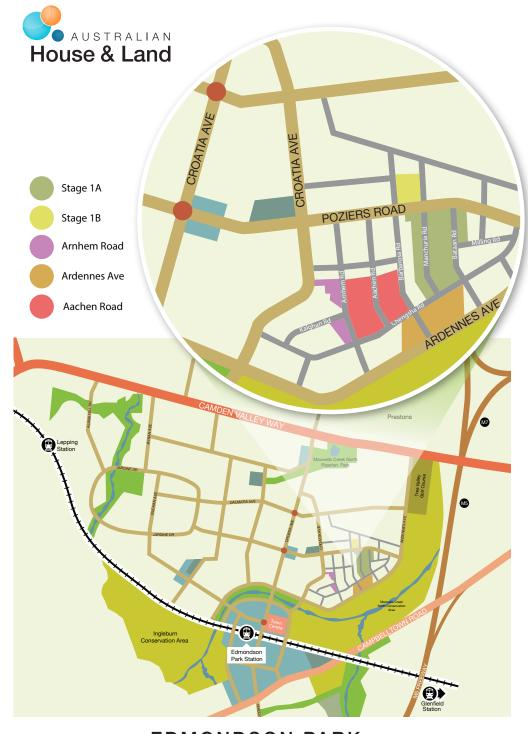


LOCATION:

Edmondson Park is the focus of residential development in Sydney's South-West with many people getting in quick so they don't miss out on this great opportunity!

Stay connected to everything you need with new parklands with high quality parks, sporting amentities, cycleways and footpaths, a new town centre located next to the new train station, and also close to M5 & M7 motorways.

Plans for Edmondson Park seek to enable the creation of distinctive, vibrant communities supported by appropriate transport and services, while preserving and enhancing the open space and natural features of the site.



EDMONDSON PARK



EDMONDSON PARK MUD MAP - Stage 1A:

Australian House & Land have 50 lots in Edmondson Park to be built by our preferred builders! With each of these lots, there are up to 5 different house designs for you to choose from to help best suit your urban lifestyle. Your design options range from Single Storeys, Double Storeys, Duplexes and even homes with attatched Granny Flats.

The heart of Edmondson Park is approximately 15 minutes walk from these lots. This is where the new modern town centre will be, connecting residents to exciting new shopping, transport and recreation opportunities.

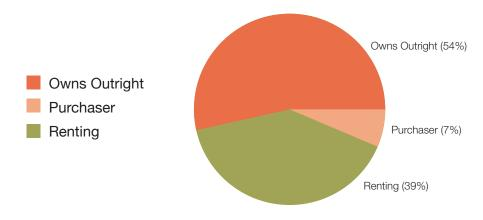


EDMONDSON PARK MUD MAP - Stage 1B:



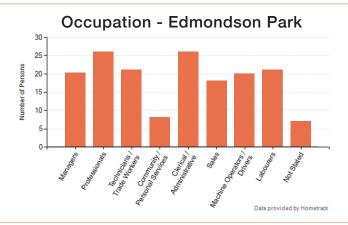
STATISTICS:

Household Occupancy in Edmondson Park

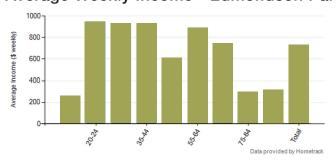


Median Property Price in Edmondson Park

Buy		Rent		
\$941,200		\$600pw		
Single Storey	Double Storey	Single Storey	Double Storey	+ Granny Flat
\$923,350	\$959,050	\$600	\$650	\$300



Average Weekly Income - Edmondson Park



*While the Material on this website has been formulated with all due care, Australian House and Land does not warrant or represent that the Material is free from errors or omission.

Australian House and Land does not warrant or accept any liability in relation to the quality, operability or accuracy of the Material.

The Material is made available on the understanding that Australian House and Land shall have no liability (including but not limited to liability by reason of negligence) to the users of the website for any loss, damage, cost or expense whether direct, indirect, consequential or special, incurred by, or arising by reason of, any person using or relying on the Material and whether caused by reason of any error, omission or misrepresentation in the Material or otherwise.



MANOI ONI & SENVICES.

Walking to Edmondson Park Train Station from our allocated lots takes aporximately 15 minutes.

This recently operating train station is located on the new South West Rail Link, providing services every 30 minutes from Lepping to Liverpool via Edmondson Park and Glenfield. As there are only 4 stops on this line, it makes travelling to these suburbs and connecting to the rest of the city much faster and enjoyable without the worry of being squashed in over crowded trains. Commuters will also be pleased to know about the new untimed station car parking spaces.

Interline Bus Service provides the estate services. Route 869 travels directly through the suburb from Ingleburn to Liverpool via Edmondson Park and Prestons. Over time, an expanded bus network including significant service and infrastructure upgrades will be delivered, linking residential areas, town centres and major centres.

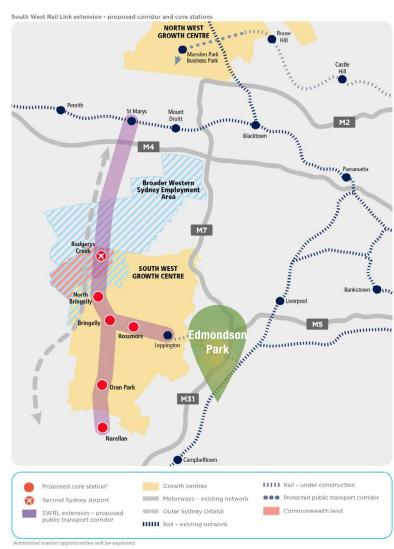
Both M7 and M5 Motorways provide fast and easy road access to Edmondson Park from Sydney's South and East, respectively.

The M5 West widening is a \$400 million project that will expand the M5 West from two to three lanes in each direction between Camden Valley Way and King Georges Road, reducing travel times for motorists.

The NSW Government has identified a potential transport corridor extension that connects with the end of the South West Rail Link at Leppington. The proposed corridor extends from Leppington to Bringelly and then heads in two directions: north to the Western Line near St Marys and south to Narellan.

The long-term extension of the South West Rail Link will support jobs and population growth in Western Sydney, including Sydney's second airport at Badgerys Creek.

For more details visit the NSW Transport website http://www.transportnsw.info/





Sydney's 2nd Airport

A second Sydney airport at Badgerys Creek will provide a significant boost to local employment in the Western Sydney region through both the construction and operating phase of the airport. The government has suggested that construction is expected to begin in 2016 and will be completed by mid-2020s.

Badgery's Creek is located centrally between Edmondson Park and Penrith.

The proposed corridor for the South West Rail Link extension includes a station at Badgerys Creek connecting to St Mary's, as shown on the image on the previous page.

Sydney Science Park, Luddenham

This multi-billion-dollar infrustracture Sydney Science Park is expected to open in 2019 with focus on establishing our regions reputation as Australia's innovation capital through fostering a vibrant, innovative and creative community, with

high-quality lifestyle opportunities such as parks and restaurants.

The park proposes to create 12,000 smart jobs to the new region in mostly high-skilled,

high-paying jobs, and educate 10,000 students in key scientific and technological disciplines along with a new town centre with retail floor space as well as parklands and water bodies, part of Sydney's South West Growth Centre.

The Park is connected by key infrastructure nodes such as the M4 and M7 Motorway and is located 10 minutes from Penrith, 15 minutes from Parramatta and five minutes from Badgerys Creek Airport.







During the peak

of the construction

an estimated 4000 jobs will be

generated.



At the heart of Edmondson Park is the new town centre that will connect residents to new shopping, transport and recreation opportunities. It will be a place where the community will meet with friends, enjoy a meal or stop by on their way home from work.

Edmondson Park town centre will be a vibrant high street-style centre, located 8 kilometres from Liverpool CBD, 45 kilometres from Sydney CBD and just five stations from Sydney's future second airport at Badgerys Creek.

The site, located adjacent to the new Edmondson Park train station and on the edge of the M5 and M7 Motorways, is the first new town centre on the South West Rail Line.

Appart from the suburb it self, other nearby shopping centres include:

- Crossroads Homemaker Centre which is located next to the estate, just over on the other side of the M5. Stores include Bunnings, Amart Sports, Freedom, Snooze, Nick Scali, Plush, The Good Guys, Bing Lee, Autobarn & Petbarn just to name a few.
- Costco is located right next to the Crossroads Homemaker Centre.

Artist's Impression of Edmondson Park Shops at Night - HASSELL



- Macartha Square is a 20 minute drive from the estate. This shopping centre is the leading retail
 destination in Sydney's South West. Located just off the M5/Hume Hwy, Macarthur Square offers a
 one stop shop for everything!
- Liverpool Westfield is an 18 minute drive from the estate. This shopping centre is also large with plenty of store to find exactly what your after.

Liverpool Hospital, which is the largets hospital in New South Wales, is located only a short 16 minute drive from the Estate.



Edmondson Park will create distinctive and vibrant communities that will allow residense to feel 'at home' with its natural attributes, lifestyle and recreational facilities.

By preserving and enhancing the open space and natural features of the new development, what more of a wonderful way to welcome you home each and every day.

Some features include:

- Parklands
- Picnic Areas
- · Sporting Amentities
- Cycleways
- Footpaths
- · Public Art



A park with picnic tables in Edmondson Park









Images from Edmondson Park amination, Landcom

EDUCATION NEARBY:

Primary Schools

- Ingleburn North Public School
- Ingleburn Public School

Secondary Schools

- · Ingleburn High School
- · Hurlstone Agricultural High School

Colleges & Universities

- TAFE South Western Sydney Institute Macquarie Fields
- University of Western Sydney Campbelltown Campus